$See \ discussions, stats, and author \ profiles \ for \ this \ publication \ at: \ https://www.researchgate.net/publication/316473107$ 

# Aquatic Sciences and Wetland Management

READS

3,120

Book · August 2010

citations 0	
1 author	:
	Mulugeta Wakjira Jimma University 14 PUBLICATIONS 20 CITATIONS SEE PROFILE

All content following this page was uploaded by Mulugeta Wakjira on 26 April 2017.

# A Module

On

# Aquatic Sciences and Wetland Management (Biol 302)

Written by:

Mulugeta Wakjira (M.Sc.)

**Reviewed by:** 

Dereje Denu (M.Sc.) Tadesse Habtamu (M.Sc.)

© CDE, Jimma University, Ethiopia

August, 2010 Jimma, Ethiopia

# Table of Contents

Prefaceiii				
Chapter 1: Introduction to Aquatic and Wetland Ecosystems 1				
1.1. Definitions and Global Proportions1				
1.2. The Inland Aquatic Ecosystems				
1.2.1. Lentic Freshwater Ecosystems				
1.2.2. Lotic Freshwater Ecosystems				
1.3. Marine Ecosystems				
1.4. Estuarine Ecosystems				
1.5. Wetland Ecosystems				
Chapter 2: Major Freshwater Bodies and Wetlands of Ethiopia 15				
2.1. Catchments/Drainage Basins				
2.2. Drainage Basins of Ethiopia 19				
2.2.1. The Ethiopian Drainage Systems				
2.2.2. Lakes				
2.2.3. Rivers				
2.2.4. Wetlands				
Chapter 3. Ecology of Aquatic Ecosystems				
3.1. Zonations in Aquatic Ecosystems				
3.1.1. Zonations in Freshwater Ecosystems				
3.1.2. Zonations in Marine Ecosystems				
3.2. Autochotonus and Allochtonous Inputs				
3.3. Community Structure				
3.3.1. Plankton community				
3.3.2. Nekton and Benthic communities				
3.4. Aquatic Ecology 40				
3.4.1. Abiotic Components 40				
3.4.2. Functional Feeding Groups 40				
Chapter 4: Water Pollution				
4.1. What is Water Pollution				

4.2. Sources of Water Pollution
4.3. Types of Water Pollutions and the Contaminants
4.4. Forests and Water Quality
Chapter 5: Water Quality Assessment
5.1. Water Quality
5.2. Water Quality Assessment Parameters
5.2.1. Physico-chemical Parameters
5.2.2. Biological Parameters
5.2.3. Sampling of Surface Waters
Chapter 6: Aquatic Resources
6.1 Fish and Fisheries77
6.2. The Ethiopian Fish and Fisheries
6.2.1. The Classification of Ethiopian Fish
6.2.2. The Ethiopian Fisheries
Chapter 7. Water Basin Management and Monitoring
7.1. Basic Water Management and Monitoring Programs
7.2. The Nile Basin Initiative (NBI)
7.3. The Water Framework Directive
7.4. Convention on Wetlands Management
References
Appendix-1. List of some of the benthic macroinvertebrates according to their
sensitivity and tolerance to water pollution 105
Appendix 2: Some of the biological indexes and scores of macroinvertebrates
in water quality assessment
Appendix-3: Trophic classification scheme for lake waters proposed by the
OECD based on the chlorophyll a concentration
Appendix-4: Some Representative Fishes in the Major Lakes and Rivers of
Ethiopia
Appendix-5: A Map showing The Nile Basin (shown in white colour) 113
Appendix 6: Assignment

# Preface

A quatic ecosystems generate a greater proportion of oxygen to the atmosphere and serve as a sink for a larger quantity of carbondioxide. They are homes to significant proportion of world biodiversity and also play a central role in maintaining the balance of nature. Fish (finfish and shellfish) are important sources of protein to human being. Moreover, freshwaters render much more benefits. For instance, they are important in hydropower generations, agricultural irrigations, navigations, drinking water supply, etc.

Nowadays the global aquatic ecosystems, especially freshwaters, are being threatened due to over use and other human impacts. This, thus, calls for their proper utilization and management to allow them continue functioning sustainably. Though studies on aquatic sciences are not abundant in Ethiopia, the country is no exception to the scenario as can be learned from the scant reports. Thus, in order to mitigate the problem, knowledge of aquatic ecosystems and their dynamics is crucial. And this in turn calls for the incorporation of aquatic science and fishery courses in the curricula of higher learning institutions which has not been a case in Ethiopia so far.

Therefore, the knowledge gained by the students from this course is believed to be of paramount importance in giving them some insights and awareness about the aquatic ecosystems, their dynamics and management. However, given the very short time to prepare and review the material, the writer would like to kindly request readers to reasonably forward their constructive comments for improvement to email addresses: <u>mulugeta.wakjira@ju.edu.et</u> or <u>enku2005@yahoo.com</u>.

The Writer

# **Chapter 1: Introduction to Aquatic and Wetland Ecosystems**

# **Chapter Objectives:**

At the end of this chapter you will be able to:

- Define an aquatic ecosystem
- Tistinguish between the freshwater, marine and estuarine ecosystems
- The section of the freshwater, marine and estuarine ecosystems
- Tistinguish between the lentic and lotic inland aquatic ecosystems
- Describe the wetland ecosystems
- The Explain the global and relative proportions of aquatic ecosystems.

# **1.1. Definitions and Global Proportions**

#### Activity:

Dear student, from your ecology course can you remember about ecosystem? What is an ecosystem? What are the two major categories of world ecosystems?

Dear student, let us now proceed to defining one of the two major ecosystem categories: Aquatic ecosystem.

This is a water ecosystem that provides many vital environmental functions both to human being and other organisms. For example:

- They are important in nutrient recycling, flood attenuation and habitats provision to wildlife (biodiversity).
- The largest proportion of rainfall comes from evaporation of water bodies.
- They are also used for human recreation, and are very important to the tourism industry, especially in coastal regions.

# Activity:

As it is a case with any type of ecosystem, what are the two major factors or components of aquatic ecosystems? Write down before you pass on to read the following sections.

Aquatic ecosystems are composed of biotic communities (also called biota) and abiotic environmental factors, which form a self-regulating and self-sustaining unit. The biotic components of aquatic ecosystems are either autotrophic or heterotrophic as described in **chapter 3**.

#### Activity:

What is the difference between autotrophic and heterotrophic organisms in aquatic habitats? Give examples.

Abiotic environmental factors of aquatic ecosystems include the amount of dissolved oxygen (DO), temperature, amount of light, salinity, pH, nutrients such as nitrogen (in the form of mainly nitrates) and phosphorus (in the form of phosphates). Refer to **section 5.2.1. of chapter 5** for more information on the abiotic components of aquatic ecosystem.

The amount of dissolved oxygen in a water body is frequently the key substance in determining the extent and kinds of organic life in the water body. Fish need dissolved oxygen to survive. Conversely, oxygen is fatal to many kinds of anaerobic bacteria. The salinity of the water body is also a determining factor in the kinds of species found in the water body. Organisms in marine ecosystems tolerate salinity, while many freshwater organisms are intolerant of salt. Freshwater used for irrigation purposes often absorb levels of salt that are harmful to freshwater organisms.

# Activity:

Aquatic ecosystems can be broadly categorized in to three. What do you call them? What are the major differences that lie among the three?

There are three major types of aquatic ecosystems:

- Inland (mainly freshwater) Aquatic Ecosystems
- Marine Ecosystems
- Estuarine Ecosystems

The inland aquatic ecosystems include lakes, rivers and streams that have negligible salinity (salt content) of a little greater than or equal to 10 gram of salt per 1 liter of water. The waters of inland aquatic ecosystems are said to be largely freshwater with an exception of a few salty lakes.

#### Activity:

The Ethiopia can you give examples of salty lake? Name it.

The marine ecosystems include seas and oceans and are characterized by high salinity reaching 370 gram of salt per liter of water. All marine waters are salty. The estuarine ecosystems are areas formed at the junction of the freshwater and marine waters.

#### Activity:

How do you compare the salt content of estuarine waters to that of freshwaters and marine waters? Explain.

The largest proportion, about 75 %, of the Earth's surface is covered by water. Marine ecosystems cover approximately 71 % of the Earth's surface and constitute about 97 % of the planet's water. The inland aquatic ecosystems, in contrast, account only for smaller proportion covering about 0.8 % of the Earth's surface and constituting 3 % of its total water. About 68.7 % of this is either frozen in glaciers and ice and 30.1 % is buried in aquifers as groundwater. The remainder is found as surface waters (in lakes, ponds, rivers, and streams) and as moisture. Lakes constitute the largest proportion (87%) of the surface waters.

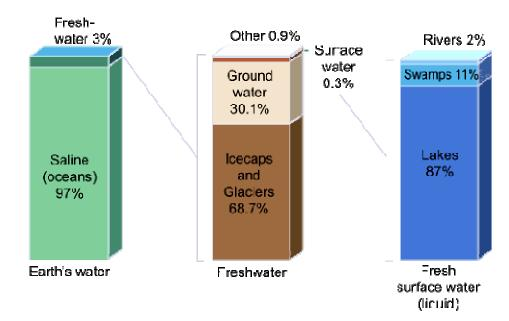


Fig.1.1. Distribution of Earth's Water

#### **1.2. The Inland Aquatic Ecosystems**

These refer to the bodies of water that are totally land locked and include freshwater ecosystems typically the lakes and rivers characterized by having low salinity of about 0.1 % or 1 % (i.e.1 gram of salt per 1kg or 1 L of water). The inland water bodies are closely linked to the terrestrial biomes that surround them or through which they flow. Overall characteristics of freshwater ecosystems are influenced by the pattern and speed of water flow, and the local climate.

The freshwater ecosystems generate nearly 3 % of net primary production and contain 41% of the world's known fish species. Three basic types of inland aquatic ecosystems can be recognized. These are lentic, lotic and wetland ecosystems.

- Lentic freshwater ecosystems are standing freshwater ecosystems such as lakes and ponds.
- Lotic freshwater ecosystems are the rapidly moving freshwater ecosystems such as rivers and streams.

#### **1.2.1. Lentic Freshwater Ecosystems**

Lakes and deeper ponds exhibit temperature stratification known as thermal stratification during the summer (warmer) and winter seasons in temperate zones.

#### Activity:

What is thermal stratification of lakes and deeper ponds? How is it formed? What factors cause the creation of thermal stratification?

However, the effect of thermal stratitifcation is more pronounced during summer season when still air condition is more prevalent. Sunlight heats the upper layers of water as far as it penetrates and the deeper water remains cold. Consequently the warmer upper water (known as **epilimnion**) becomes separated from the lower colder water (known as **hypolimion**). A narrow zone of water that separates between the warmer and colder waters undergoes a rapid or exponential temperature change and it is known as **thermocline** (See Fig. 1.2. below)

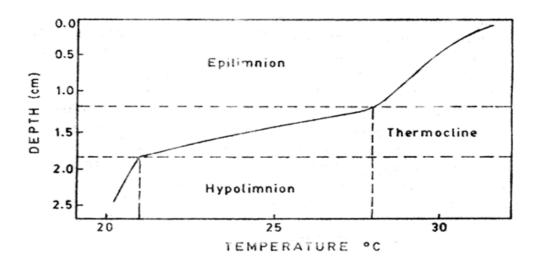
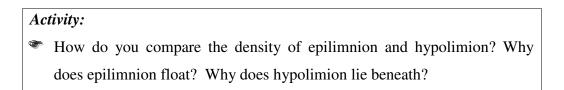


Fig 1.2. An Illustration of Thermal Stratification



Lakes are often classified as:

- Oligotrophic lakes: are often deep, nutrient-poor lakes in which the phytoplankton is not very productive. In oligotrophic lakes the water is usually clear and the profundal (bottom) zone has high oxygen concentration since little detritus is produced in the limnetic (upper) zone to be decomposed.
- **Mesotrophic lakes:** lakes having moderate productivity level
- Eutrophic lakes: are shallow, nutrient-rich lakes with very productive phytoplankton. The eutrophic waters are usually murky due to large phytoplankton populations and the large amounts of detritus being decomposed may result in oxygen depletion in the profundal zone.

#### Activity:

What do you think is a criterion for classifying lakes into the above three trophic classes? The classification of lakes in to such trophic classes is based on the level of productivity or amount of organic matter produced. Trophic status of a lake thus reflects the productivity level of a lake.

#### Activity:

Do you think that an oligotrophic lake remains less productive for ever or it can develop into more productive (eutrophic) lake? Explain how.

Oligotrophic lakes may develop into eutrophic lakes over time if runoff from surrounding terrestrial habitats brings in mineral nutrients such as nitrates and phosphates.

#### Activity:

Which human activities do you think may increase the nutrient content of runoff and thus can cause lake eutrophication?

Human activities increase the nutrient content of runoff through:

- Lawn and agricultural fertilizers
- Municipal wastes

These activities enrich lakes with the nitrogen and phosphorus concentrations which in turn increases phytoplankton and plant growth. Algal blooms and increased plant growth results in more detritus and can lead to oxygen depletion due to increased decomposition.

#### Activity:

What is detritus? How does it pose oxygen depletion or shortage in the water?

Moreover, **Lake Ecosystems** can be divided into various horizontal and vertical zones such as littoral, limnetic and profundal (See section 3.1).

#### Activity:

Dear student, we are now coming to another type of lentic ecosystem:
 Ponds. How do ponds differ from lakes? Write down your answer.

**Ponds** are a specific type of freshwater ecosystems that are largely based on the autotrophic algae which provide the base trophic level for all life in the area. The largest predator in a pond ecosystem is normally fish and inbetween range smaller insects and microorganisms. It may have a scale of organisms from small bacteria to big creatures like water snakes, beetles, water bugs, frogs, tadpoles, and turtles.

#### 1.2.2. Lotic Freshwater Ecosystems

Lotic ecosystems are water bodies such as rivers and streams that move continuously in one direction. The structure of lotic ecosystems changes from their point of origin (headwaters) to where they empty into a larger body of water (mouth).

#### Activity:

How does the water at the headwater differ from that at the or near the river mouth? Why?

At the headwaters, the water:

- Is cold and clear
- Carries little sediment
- Has few mineral nutrients
- The channel is narrow with a rocky substrate
- The water flows turbulently

Near the mouth, the water:

A Module for Aquatic Sciences and Wetland Management (Biol 302)

- Moves slowly and is more turbid due to sediment entering from other streams and erosion
- The nutrient content is also higher
- The channel is usually wider with a silty substrate that has resulted from deposition of silt.

#### Activity:

What factors influence the rate of flow, nutrient content, amount of oxygen, turbidity, etc of rivers and streams?

Rivers with rough and shallow bottoms produce turbulent flow known as **riffles**. In contrast, rivers with smooth and deep bottoms result in a slower, smooth flow called **pools**.

Nutrient content of the water is higher in streams and rivers flowing through densely vegetated regions due to leaves and other vegetation entering the water adding organic matter and where erosion takes place which increases inorganic nutrient content.

Oxygen content of the water is affected by the flow rate;

- Turbulent flow constantly oxygenates the water giving rise to greater biodiversity
- While slow pool water contains relatively little oxygen and poor biodiversity.

Turbidity reflects the amount of material suspended in the water; streams and rivers flowing through areas of high erosion will have more suspended materials than those surrounded by hard substrates. Large amounts of suspended organic matter also increase turbidity.

The biological communities found in rivers and streams also differ from headwaters to mouth; they also differ from those found in ponds and lakes. In upstream areas where water is cool, clear and has high oxygen content, many insects and fish are found.

Due to the relatively high water current, large plankton communities are not common in rivers and streams. Thus photosynthesis which supports the food chains is a function of attached algae and rooted plants.

#### **1.3. Marine Ecosystems**

Marine ecosystems provide most of the planet's rainfall through evaporation. The world's climate and wind patterns are also affected by ocean temperatures. They generate 32 % of the world's net primary production. Marine algae produce a large portion of the Earth's oxygen and consume large amounts of carbon dioxide. Although the actual salinity varies among different marine ecosystems, they are generally characterized by high salinity of 3.7 % or 37 ‰ (i.e. 37 grams of salt per 1 kg or 1 L of water). Marine ecosystems can be divided into various horizontal and vertical zones such as intertidal (littoral), neritic, oceanic, etc (See section 3.1).

# Activity:

Dear student, can you mention some examples of abiotic factors that can affect the ecology of marine ecosystems?

The following some examples of abiotic factors important in marine ecology:

Temperature affects biological processes and the ability of most organisms to regulate their body temperature. Temperature affects metabolism: few organisms have active metabolisms at temperatures close to 0° C and temperatures above 45° C denature most essential enzymes. The actual body temperature of ectotherms is affected by heat exchange with the environment; most animals maintain a body temperature only a few degrees above or below ambient temperature. Even **endotherms** function best within the temperature range to which they are adapted.

- Salinity: marine organisms can be euryhaline (i.e. wide range of tolerance) or stenohaline (narrow range of tolerance) according to their salt tolerance.
- Sunlight provides the energy that drives nearly all ecosystems although only photosynthetic organisms use it directly as an energy source. In aquatic environments, water selectivity reflects and absorbs certain wavelengths; therefore, most photosynthesis occurs near the water surface. The physiology, development, and behaviour of many animals and plants are often sensitive to photoperiod.
- **Rocks and soil:** The physical structure, pH, and mineral composition of soil limit distribution of plants and hence animals that feed on those plants. The composition of the substrate in a stream or river greatly influences the water chemistry, which in turn influences the plants and animals. The type of substrate influences what animals can attach or burrow in intertidal zones.
- Wind amplifies the effects of temperature by increasing heat loss by evaporation and convection; wind also increase the evaporation rate of animals and transpiration rate of plants, resulting in more rapid water loss. Mechanical pressure of wind can affect plant morphology (for example, inhibiting growth of limbs on windward side of trees).
- Periodic disturbances such as fire, hurricanes, typhoons, and volcanic eruptions can devastate biological communities, after which the area is recolonised by organisms or repopulated by survivors. May go through a succession of changes. Those disturbances that are infrequent (volcanic eruptions) do not illicit adaptations. Adaptations do evolve to periodically recurring disturbances such as fires.

#### **1.4. Estuarine Ecosystems**

An **estuary** is the area where a freshwater stream or river merges with the ocean. Salinity within the estuary varies from nearly fresh water to ocean water; varies daily in areas due to rise and fall of tides. Thus the estuarine waters are often known as brackish. Estuaries are very productive due to nutrients brought in by rivers and have a diverse flora and fauna. Salt marsh grasses, algae, and phytoplankton are the major producers. Many species of annelids, oysters, crabs and fish are also present. Many marine invertebrates and fish breed in estuaries. A large number of waterfowl and other semiaquatic vertebrates use estuaries as feeding areas.

#### **1.5. Wetland Ecosystems**

Wetland ecosystems are areas where the soil is saturated or inundated for at least part of a time. Wetlands occur where the water table is at or near the surface of the land, or where the land is covered by shallow water. In general wetlands can be defined as areas where water is the primary factor controlling the environment and the associated flora and fauna.

#### Activity:

To you think that wetlands are aquatic or terrestrial ecosystems? Why?

The soils of the wetlands are water logged creating anaerobic conditions. They, thus, contain characteristic fauna and flora specially adapted to water logged soil condition. Wetlands are, therefore, considered transition ecosystems between the aquatic and terrestrial ecosystems as they are neither fully terrestrial nor are fully aquatic.

Globally the total proportion of wetlands is not exactly known mainly due to their seasonal and spatial variability. Estimates are that wetlands occupy nearly about 6 % of the world's land area which is three times the area of lakes.

Wetlands are among the world's most productive environments important for maintaining key ecological processes and socio-economic benefits to local communities (See a section on "Wetlands" in **chapter 2**).

#### Activity:

Do you think that wetlands are various types? How do they differ from each other?

Classification of the wetlands into certain categories also varies according to specified characteristics such as vegetation, hydrology, soils, animal species present, function, value, etc and the purpose of classification. According to Ramsar convention, five major wetland types are generally recognized:

- Marine wetlands: coastal wetlands including coastal lagoons, rocky shores, and coral reefs
- Estuarine wetlands: including deltas, tidal marshes, and mangrove

#### swamps

- Caracustrine wetlands: wetlands associated with lakes
- **Riverine wetlands:** wetlands along rivers and streams
- Palustrine wetlands: wetlands such as marshes, swamps and bogs

#### Activity:

- 1. What is Ramsar Convention about? Refer to chapter 7 for further details.
- 2. Which of the above mentioned wetland types could be found in Ethiopia?

# Chapter Review Questions

Answer the following questions properly. Refer to the appropriate sections to confirm your answers

- 1. What are the values of wetlands both to human being and other organisms?
- 2. What are abiotic components in an ecosystem? Give examples of abiotic components in aquatic ecosystems
- 3. What are biotic components in an ecosystem? Give examples of biotic components in aquatic ecosystems
- 4. What are the three major categories of aquatic ecosystems? How do they differ in terms of salinity?
- 5. What are wetland ecosystems? How do they differ from the aquatic ecosystems?
- 6. What proportion of the earth's surface is water? What proportion of the earth is freshwater? Marine water?
- 7. What are the lentic ecosystems? lotic ecosystems? Give examples for each type of ecosystem.
- 8. What is thermal stratification?
- 9. What are epilimnion, hypolimnion and thermocline?
- 10. What are the different categories of lakes according to their productivity? List them down and define each.
- 11. What is eutrophication? Which human activities may accelerate the rate of eutrophication?
- 12. What are riffle rivers? Pool rivers?
- 13. What are the five major categories of wetlands? List them down and define each

# Chapter 2: Major Freshwater Bodies and Wetlands of Ethiopia

#### Chapter Objectives:

At the end of this chapter you will be able to:

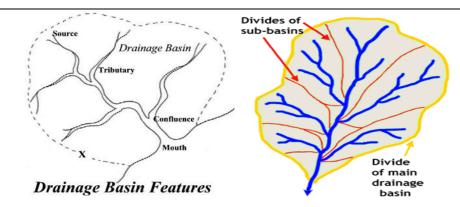
- Define the term catchment
- Sketch an illustration of drainage system
- <sup>©</sup> Explain the catchment characteristics and their importances
- This down the Ethiopian catchment systems
- Discuss the characteristics and importances of Ethiopian lakes, rivers and wetlands

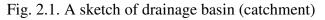
# 2.1. Catchments/Drainage Basins

**Catchment** (also known as drainage basin) is an area of land where water drains down into water bodies such as river, lake, wetland, seas and oceans. The terms catchment, catchment area, catchment basin, drainage area, drainage basin, river basin, water basin are often used synonymously. **Drainage system** is a system of network of streams, rivers, standing water bodies (e.g. lakes) and wetlands together with the catchment area.

#### Activity:

Dear student, Ethiopia has considerable number of drainage basins or systems. Please list down the major drainage basins of the country. This is important for your understanding of the next sections of this chapter.





Dear student, Nile (Abay) and Baro-Akobo drainage basins are two of the Ethiopian drainage basins.

#### Activity:

What do we call the demarcation or separation between such two drainage basins? What are examples of such separations between the drainage basins?

Adjacent catchments are separated from one another by **watershed** (also known as a drainage divide) which is an elevation (e.g. mountains, hills or ridges) that separates one catchment area from another catchment area. The term is, however, sometimes used synonymously with catchment. On one side of a watershed, rivers and streams flow in one direction and on the other side they flow in another direction. Because catchments or drainage basins are coherent entities in a hydrological sense, it has become common to manage water resources on the basis of individual basins i.e. they can be used as **management units** of water resources.

There are numerous **ocean drainage basins** throughout the world. Examples include the Atlantic Ocean drainage basin, the Pacific Ocean drainage basin, the Indian Ocean drainage basin, the Southern Oceans drainage basin. The Atlantic Ocean drainage basin is the largest draining about 47% of all land in the world.

#### Activity:

Among all the river basins in the world, which river basin is the largest in terms of: (a) total area covered? (b) the amount of water drained?

In the world the three largest **river drainage basins** (by area), from largest to smallest, are the Amazon basin, the Congo basin, and the Mississippi basin; and the three rivers that drain the most water, from most to least, are the Amazon, Congo, and Ganges Rivers.

**Endorheic drainage basins** are inland or closed basins that do not drain out into an ocean whereas **exorheic drainage basins** are characterized by external drainage. In endorheic drainage basins evaporation is the primary means of water loss and the water is typically more saline.

#### Activity:

The Ethiopian drainage basins fall into three topographic units: the western, south eastern and rift valley. Which of these topographic units consists of endorheic and exorheic drainage basins?

Catchment characteristics (also known as catchment factors) such as catchment morphology, catchment size, catchment soil, catchment topography, catchment shape, catchment vegetation type, catchment land use system, etc are important factors that affect various aspects of the water body located in the basin.

# Activity:

Dear student, before you proceed to the following sections, please try to write down how these catchment characteristics are important.

**Catchment geomorphology** (rock or soil type) influences the water quality characteristics, such as the nutrients, total suspended solids (TSS) and conductivity, of the water body (river or lake) located in the basin. For instance, if the soil of the catchment is a lime stone, electrical conductivity of the aquatic ecosystem increases because of the dissolution of carbonate minerals. Please see section 5.2 for better understanding of nutrients, TSS, water conductivity, etc.

**Catchment size** is also important in determining the characteristics of the water bodies located in the catchment area. Catchment size helps determine the amount of water reaching the river, as the larger the catchment the greater

the potential for flooding. Moreover, the bigger the catchment means relatively there will be more contact with soil before water reaches the lake. Catchments are thus important elements to consider in ecology because as water flows over the ground it can pick up nutrients, sediment, and pollutants that can affect the ecological processes along the way as well as in the receiving water source.

**Catchment topography and shape** determine the speed of run off to the river. Run off from mountainous areas reach the river faster than from flat or gently sloping areas and a long thin catchment will take longer to drain than a circular catchment.

#### Activity:

Suppose you have two river systems where agricultural fertilizers are intensively used in the surrounding agricultural land in one river system, and with no agricultural activities in the surroundings of the other river system, what differences in characteristics can you observe between the two river systems? Why?

The **catchment soil type** determines the amount of water that reaches the river. Sandy soils are very free draining and rainfall on sandy soil is likely to be absorbed by the ground. However, soils containing clay can be almost impermeable and therefore rainfall on clay soils will run off and contribute to flood volumes.

**Catchment vegetation cover** is important in reducing surface run off into the water body from the catchment area and thus contributes to good water quality of the water body (see section 4.4. on how a vegetation or forest cover helps in water quality).

Type of **catchment land use** can affect the receiving water body in many ways. They contribute to the volume of water reaching the river. Moreover,

human practices such as farming, cattle grazing, and industries of various types all can contribute to some sort of pollutants that can reach the water body.

#### 2.2. Drainage Basins of Ethiopia

# 2.2.1. The Ethiopian Drainage Systems

Ethiopia, often called the water tower of northeast Africa, is endowed with some 7000 km length of flowing water and some 7000 km<sup>2</sup> of standing water. The drainage patterns are the result of the topographic features formed by the recent geologic activity of the Cenozoic Era during the Tertiary Period. Ethiopia, with its various geologic formations and climatic conditions, is endowed with considerable freshwater resources and wetlands.

#### Activity:

Dear student, the figure below (Fig.2.2.) shows most of the Ethiopian drainage basins. However, it is possible to categorize the various drainage basins into three major topographic regions. Can you please list down these three topographic units? What do we mean by topography? A Module for Aquatic Sciences and Wetland Management (Biol 302)

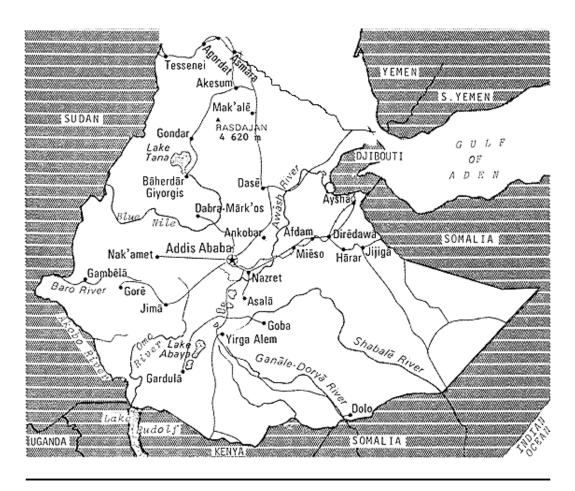


Fig. 2.2. The Major Ethiopian Drainage Systems

The drainage systems of Ethiopia can be broadly divided into three topographic regions which in turn are further subdivided in to drainage basins. These are: the western drainage system, the south eastern drainage system and the Rift Valley drainage system.

The Western drainage system: includes the Tekeze drainage basin, Abay (Blue Nile) drainage basin, Baro-Akobo drainage basin and Gibe-Omo drainage basin. The major lakes, such as Tana Lake, are located within this drainage system. This is the largest drainage system that drains nearly 40 % of the total area and 60 % of the annual water flow. This is an exorheic system in which the rivers in the system ultimately drain into the Mediterranean Ocean.

- The South-eastern drainage system: includes Wabishebele and Ghenale drainage basins. This is also an exorheic system in which the rivers in this system ultimately drain into the Indian Ocean.
- The Rift valley drainage system: includes Awash drainage basin and major lakes such as Ziway, Shala, Abijata, Awassa, Abaya and Chamo are located in the Rift Valley. This is generally an endorheic or closed system with no external flow.

#### 2.2.2. Lakes

The Ethiopian lakes roughly occupy some 7000 km<sup>2</sup> area. The formation of most of the natural lakes is associated with tectonic and volcanic activities and thus most are **crater lakes.** The high land lakes include Lake Tana, Lake Hayq (near Dessie), Ashengie, Lake Wonchi (near Ambo), and Bishoftu (Debrezeit) Lake groups (such as Lake Hora, Lake Bishoftu, Lake Kuriftu and Lake Arenguade, etc). The Rift Valley lakes include lakes in:

- The northern rift valley lakes: Awassa, Langano, Abijata, Sahlla and Ziway
- The southern rift valley lakes: Abaya, and Chamo and Chew Bahir

The man made lakes known as reservoirs include Koka Reservoir, Fincha Reservoir, Melka Wakena Reservoir, Gilgel Gibe Reservoir, Tekeze Reservoir, etc.

#### Activity:

Now we have seen that reservoirs are man made lakes. Can you please explain how they are formed and their primary purpose? Those mentioned above, are they primarily meant for the purpose of fishery development? Explain.

Lake	Area (Km <sup>2</sup> )	Max. Depth (m)
Tana	3600	9
Abaya	1150	13
Chamo	551	10
Ziway	434	4 (shallowest)
Shala	409	266 (deepest)
Abijata	205	14
Koka	205	9
Awassa	129	46

 Table 2.1. Some of the Major Ethiopian Lakes

# Activity:

Among the Ethiopian lakes mentioned above, which ones are important in fisheries?

Though fishery activities (See chapter 6) are not well developed in Ethiopia, some practices are seen in most of the lakes mentioned above. However, most of the fishery activities are common in Rift valley lakes and Lake Tana.

# 2.2.3. Rivers

The Ethiopian rivers are more than 7000 km long. The major rivers located among the various drainage basins are summarized in Table 2.2. Ethiopian rivers are characterized by:

- Extreme seasonal fluctuation due to the marked seasonality of the rainfall:
  - They carry only small amount of water and some even dry up along part of their courses during dry season.
  - $\circ$   $\,$  High volume and run off during wet seasons

A Module for Aquatic Sciences and Wetland Management (Biol 302)

- Steep flow and profiles:
  - Flowing from highlands of over 2,000-3,000 meters to a low land of an elevation less than 500 meters.

#### Activity:

- Dear student, can you now guess why most of the Ethiopian rivers are said to carry much soil along their course?
- *The rivers have high erosive power due to their steep flow.*

#### Activity:

Which of the Ethiopian waters (lakes or rivers) are more important for fishery purpose? Why?

Table 2.2. The Major Rivers of Ethiopia

	Length (Km)			
River	Total	Inside	Outside	Major tributaries
Abay (Blue Nile)	1360	800	560	Dabus, Didesa, Fincha, Guder, Muger,
Wabishebele	2000	1340	660	Ramis, Erer, Daketa, Fafen
Ghenale	1050	480	570	Dawa, Weyb, Welmel, Mena
Awash	1200	1200	-	Akaki, Kesem, Borena, Mile
Tekeze	1168	608	560	Atbara, Angreb
Omo/Ghibe	760	760	-	Gojeb
Baro	507	227	280	Akobo

Many Ethiopian rivers including Abay are difficult for fisher activities primarily due to:

- The steep gorge of the rivers that extends for a large portion of the basin
- The presence of crocodiles in many segments of the rivers.

A Module for Aquatic Sciences and Wetland Management (Biol 302)

Generation Moreover many of the tributaries dry or their volumes are highly reduced during the dry seasons.

#### Activity:

Dear student, in the above section under "the Ethiopian drainage systems" we have mentioned about the flow pattern of the Ethiopian rivers found within the three topographic regions. Please recall and write down the flow patterns of the rivers.

The Ethiopian rivers generally flow into:

- Generation Mediterranean Ocean: Which drainage system belongs here?
- Indian Ocean: Which drainage system belongs here?
- Close (inland) flow .i.e. with no external flow: Which drainage system belongs here?

#### Activity:

Dear student, why do you think that the Ethiopian rivers flow in the pattern mentioned above?

The general flow pattern of Ethiopian rivers is determined by the **topography** of the country:

- Western and South eastern highlands have an outward slopping topography resulting in the out-ward flow of the rivers. Consequently most major rivers of Ethiopian high lands cross the border and become internationally significant.
  - Baro-Akobo, Abay (Blue Nile) and Tekeze rivers drain west ward into the Mediterranean Ocean.
  - Ghenale and Wabi Shebele Rivers drain east ward into the Indian Ocean.
- Rift Valley has an in ward slopping resulting mainly in an inland drainage system.

# Activity:

- 1. How many countries contribute to the Nile River basin that crosses Sudan and Egypt before draining into the Mediterranean Ocean? Can you name the countries? (See chapter 7)
- 2. Among the Nile basin countries, Ethiopia is the major contributor to the Nile River via its Abay (Blue Nile) River. How much percent of the total water does Abay (Blue Nile) contribute to the Nile River?
- 3. What is the origin of White Nile and where does it confluence with the Blue Nile (Abay) River to form the Nile River?

# 2.2.4. Wetlands

In Ethiopia wetlands are distributed all across the topographic unit of the country ranging from the lowlands of salt lakes in the Afar depression to the freshwater shallow lakes at Bale and Semen Mountains. They are estimated to constitute 2% of the total area of the country.

# Activity:

What is the local name of a vegetation that is characteristic of most wetlands in Ethiopia?

Swamps and marshes are the predominant forms often identified by reference to a vegetation locally known as "cheffe", which is the typical vegetation in most wetlands. Marshes are periodically saturated, flooded, or opened with water and characterized by herbaceous vegetation adapted to wet soil conditions. Swamps are, however, fed primarily by surface water inputs and are dominated by trees and shrubs. They are characterized by very wet soils during the growing season and standing water during certain times of the year.

# Activity:

Do you think that wetlands are important? Think carefully of this question before you pass on to read the following parts. Wetlands are most productive environments important in:

- Maintaining key ecological processes (reduce siltation, purifies water, ground water recharge and discharge, etc)
- Supporting high biodiversity (such as waterfowl, mammals, reptiles, amphibians, fish and invertebrate species, medicinal plan species)
- Providing socio-economic benefits to local communities

#### Activity:

Dear student, I hope that you can locate some wetlands in your area. What are these wetlands used for by the local people? List them down.

In Ethiopia, the socio-economic benefits of wetlands include:

- Provision of clean water supplies throughout the year
- The wetland vegetation, such as "cheffe", reeds, palms, bamboos and papyrus, etc are harvested by the local people for roofing and making of various crafts including boats.
- The other wetland plants, such as *Hygrophila auriculata* (locally known as *balanworanti*) are used for medicinal purpose
- *<sup>ce</sup>* Most wetlands are used for cattle grazing and watering
- Wetlands are also used to cultivate maize and other edible plants during dry season.

# Activity:

- Dear student, in the above section we have seen how wetlands are important in nature and to human beings.
- 1. However, it is commonplace to see people draining and converting wetlands into dry lands. What do you think should be done to preserve the wetlands to ensure sustainability of their values and function? (Relate this to a section on wetland management in chapter 7).
- 2. Some people associate wetlands to malaria transmission, a major killer disease in the world. Do you think that is true? How?
- 3. Are you in favour of or against the idea of the need for the proper management of wetlands? Should they be kept or avoided? Explain.

# Chapter Review Questions

Answer the following questions properly. Refer to the appropriate sections to confirm your answers

- 1. What is catchment or drainage basin?
- 2. List down the seven Ethiopian drainage basins.
- 3. Categorize the Ethiopian drainage basins into their respective topographic regions. What are the three Ethiopian drainage topographic regions?
- 4. Give examples of rivers and lakes located in each basin
- 5. Which of the Ethiopian lakes and rivers are mainly important in fisheries?
- 6. What are the differences between the endorheic and exorheic drainage basins?
- 7. Which of the Ethiopian drainage basins are endorheic? Exorheic?
- 8. What is watershed? Give examples
- 9. List down the various catchment characteristics that can affect the various aspects of a water body located in a giver drainage basin.
- 10. What are the characteristics of Ethiopian rivers in terms of the amount of water and flow pattern?
- 11. Why are the Ethiopian rivers said to be highly erosive?
- 12. Which wetland types are much common in Ethiopia?
- 13. What the various ecological functions of wetlands? Their socioeconomic functions?

# **Chapter 3. Ecology of Aquatic Ecosystems**

# **Chapter Objectives:**

At the end of this chapter you will be able to:

- Describe about zonations in aquatic ecosystems
- Distinguish between the autochthonous and allochtonous inputs of the aquatic environments
- Discuss about the community structure and functional feeding groups in aquatic ecosystems
- Discuss the ecology of marine and freshwater ecosystems

# **3.1. Zonations in Aquatic Ecosystems**

# **3.1.1.** Zonations in Freshwater Ecosystems

Deep lakes are often divided in to some horizontal and vertical distinct zones, each with its characteristic community of organisms as shown below in Fig. 3. 1.

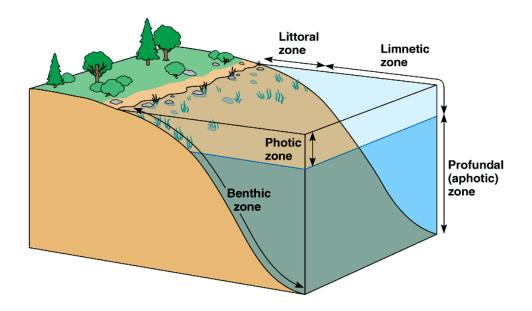


Fig.3.1. Zonations in Lakes

The **littoral** zone is shallow, well-lighted, warm water close to shore characterised by the presence of rooted and floating vegetation, a diverse attached algae community, and a very diverse animal fauna including suspension feeders (e.g. clams), herbivorous grazers (e.g. snails), and herbivorous and carnivorous insects, crustaceans, fishes, amphibians, some reptiles, waterfowl, and mammals.

**Photic** (**euphotic**) zone is the upper layer in the limnetic zone where light is sufficient enough for the rate of photosynthesis to exceed the rate of respiration. **Aphotic** (**dark**) zone is the lower zone that receives little or no light, due to the absorption of light attenuation in the upper water column, and no photosynthesis occurs.

The **limnetic** zone is the open, well-lighted waters away from the shore occupied by phytoplankton (algae and cyanobacteria) which are photosynthetic, zooplankton (rotifers and small crustaceans) that grazes on phytoplankton, and small fish that feed on the zooplankton. Occasionally large fish, turtles, snakes, and piscivorous birds are also seen in this zone.

The **profundal** zone is the deep, aphotic zone lying beneath the limnetic zone where water temperature is usually cold. This is an area of decomposition where detritus is broken down; thus oxygen is low and mineral nutrients are usually plentiful due to cellular respiration of decomposers. Waters of the profundal zone usually do not mix with surface waters because of density differences related to temperature. Mixing of these layers usually occurs twice each year in temperate lakes and ponds; this results in oxygen entering the profundal zone and nutrients being cycled into the limnetic zone.

#### Activity:

Dear student, can you now enumerate the differences among the littoral, limnetic and profundal zones of a lake?

#### **3.1.2.** Zonations in Marine Ecosystems

Marine ecosystems can be divided into various horizontal and vertical zones such as intertidal (littoral), neritic, oceanic, etc as described below.

#### Activity:

Dear student, in which of the two aquatic ecosystems (lake or marine) do you expect more zonations? Why? How do the lake zones compare and contrast with those of marine ecosystem (oceans and seas)?

A **photic** (also known as **euphotic**) **zone** is present and extends to the depth at which light penetration supports photosynthesis; occupied by phytoplankton, zooplankton and many fish species. The **aphotic** (**dark**) **zone** is below the level of effective light penetration and represents a majority of the ocean's volume. The **intertidal zone** is the shallow zone where the terrestrial habitat meets the ocean's water. The **neritic zone** extends from the intertidal zone, across the shallow regions, to the edge of the continental shelf. **Oceanic zones** extend over deep water from one continental shelf to another. **Pelagic zones** refer to open waters of any depth. **Benthic zones** refer to the seafloor.

**Intertidal (littoral) zone** is a shore area between high and low tides. Consequently, organisms inhabiting this zone have adaptations that enable them to survive periodic exposure to the air and wave action. Examples of habitats occurring in this zone include mangrove swamps, seagrasses, coral reefs and sandy beaches. These habitats all come with their unique challenges and are inhabited by a wide variety of organisms and some of these regions are quite productive as described below. These include Mangrove, Sea grass, Coral reefs, Rocky inter tidal zones.

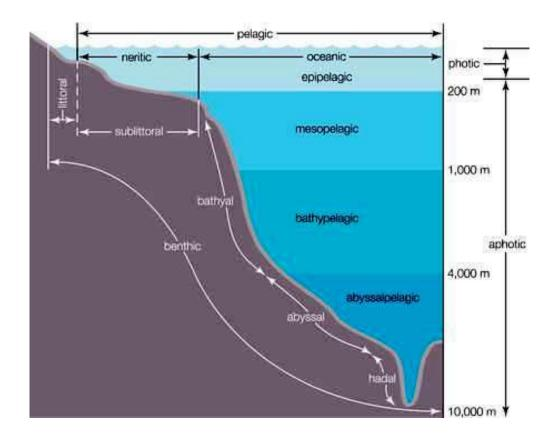


Fig. 3.2. Zonations in Marine Ecosystems

- Dear student, before you read the following parts on the various examples of marine intertidal zone, what do you think are the challenges (for life to live there) associated with the habitats?
- Mangrove is a marine a habitat comprised of a number of salt-tolerant (halophytic) plant species, of which there are more than 12 families and 50 species worldwide. Mangrove plants have a tangle of roots which are often exposed above water, leading to the nickname "walking trees." The roots of mangrove plants are adapted to filter salt water, and their leaves can excrete salt, allowing them to survive where other land plants cannot.

Mangroves are important marine habitats providing food, shelter and nursery areas for fish, birds, crustaceans and other marine life.

- Seagrass is a flowering plant (angiosperm) that lives in a marine or brackish environment. There are about 50 species of true seagrasses worldwide. Seagrasses are found in protected coastal waters such as bays, lagoons, and estuaries and in both temperate and tropical regions. Seagrasses attach to the ocean bottom by thick roots and rhizomes, horizontal stems with shoots pointing upward and roots pointing downward. Their roots help stabilize the ocean bottom. Seagrasses provide an important habitat to a number of organisms. Some use seagrass beds as nursery areas, others seek shelter there their whole lives. Larger animals such as manatees and sea turtles feed on animals that live in the seagrass beds.
- Coral reefs are marine habitats formed by hundreds of coral species found in the world's oceans in littoral. There are two types of corals: hard corals and soft corals. Only hard corals build reefs. While the majority of coral reefs are found in tropical and sub-tropical water within the latitudes of 30 degrees north and 30 degrees south, there are also deep water corals in colder regions. Coral reefs are complex ecosystems supporting a wide array of marine species. The largest and most well-known example of a tropical reef is the Great Barrier Reef in Australia.
- Rocky intertidal zones are vertically stratified and inhabited by organisms that possess structural adaptations that allow them to remain attached in this harsh environment. The uppermost zone is submerged only by the highest tides and is occupied by relatively few species of algae, grazing mollusks, and suspension-feeding barnacles; these organisms have various adaptations to prevent dehydration. The middle zone is exposed at low tide and submerged at high tide; many species of algae, sponges, sea anemone, barnacles, mussels, and other invertebrates

are found in this area. The diversity is greater here due to the longer time spans this area is submerged. Tide pools are often found in the middle zone. These are depressions which are covered during high tide and remain as pools during low tide; tidepool organisms face dramatic salinity increases as water evaporates at low tide. The low intertidal zone is exposed only during the lowest tides and shows the greatest diversity of invertebrates, fishes and seaweeds.

**Neritic zone** is the relatively shallow part of ocean that extends to the edge of the continental shelf. Primary productivity here depends on planktonic algae growing as deep as the light can reach.

**Oceanic zone** (**pelagic**) is the open part of an ocean located over the ocean basins extending from one edge of continental shelf to the next. In this zone despite its diversity of life, primary productivity is much limited to the depths that light can reach. The producers are planktonic algae that support secondary and higher consumers (e.g., fish) in the nekton.

**Abyssal plain** is the bottom of the ocean basins which is relatively unvarying region largely inhabited by sparse populations of bottom-dwelling organisms that make up the **benthos**. These are consumers and decomposers which depend on the organic matter drifting down from the upper portions of the sea.

The **Benthic zone** (**deep sea**) includes the deepest, darkest, coldest parts of the ocean. In this zone are found unique habitats namely the **hydrothermal vents** that remained unknown until about 30 years ago, when they were discovered in the submersible *Alvin*. Hydrothermal vents are found at an average depth of about 7,000 feet and are essentially underwater geysers created as a result of cracks in the ocean floor due to the movement of plate tectonics. Ocean water enters these cracks, is heated up by the Earth's magma, and then released through the hydrothermal vents, along with minerals such as hydrogen sulfide. The water coming out of the vents can reach incredible

temperatures of up to 750 degrees F. Despite their threatening description, hundreds of species of marine life thrive in this habitat.

## 3.2. Autochotonus and Allochtonous Inputs

**Autochthonous inputs** refer to the organic production within the water body as a function of the primary producers such as phytoplankton. This is the major source of organic supply to the life in the aquatic habitats. On the other hand **allochtonous input** refers to organic materials (such as leaves, branches and dead bodies) washed into the system. Allochtonous inputs provide an important food source, especially where dense vegetation along the shore blocks out sunlight or high turbidity prevents light penetration.

# 3.3. Community Structure

Classes of organisms found in aquatic ecosystems can be categorized as **plankton**, **nektons** and **benthos**.

## Activity:

Dear student, can you please write down the differences among these three categories of aquatic organisms and give example to each?

# **3.3.1. Plankton community**

The term **plankton** is derived from the Greek word "*planktos*", meaning "drifter" to indicate their movement which is largely dependent on water currents. Plankton are any drifting organisms including animals, plants or bacteria that inhabit the pelagic zone of aquatic ecosystems. While some forms are capable of independent movement and can swim hundreds of meters vertically in a single day (Diel Vertical Migration), their horizontal position is primarily determined by the surrounding water currents. They provide a crucial source of food to larger aquatic organisms such as fish. Moreover, they are important in the biogeochemical cycles of many important chemical elements including carbon.

### Activity:

Dear student, plankton can be categorized as transient and permanent plankton. What does this mean?

In a plankton community two forms can be recognized: **holoplankton** and **meroplakton**. Plankton such as most algae, copepods, salps and jelly fish spending their entire life as plankton are termed as **holoplankton**. In contrast, those which are planktic only for part of their lives, such as the larval stages of fish, crustaceans, starfish, etc, are known as **meroplankton**.

## Activity:

- 1. To which of the plankton categories (Meroplankton or Holoplankton) do the terms transient and permanent refer?
- 2. In aquatic environments, what factors do you think may determine the abundance and distribution of plankton?

Plankton abundance and distribution are strongly dependent on factors such as ambient nutrients concentrations, the physical state of the water column, and the abundance of other plankton. Local abundance varies horizontally, vertically and seasonally primarily because of the availability of light.

## Activity:

Dear student, what do the terms horizontal and vertical refer to in the abundance and distribution of plankton?

The term "vertical" refers to variation at different points along the depth (i.e. from top to bottom or bottom to up) and "horizontal" refers to variation along the length or the width of the water body.

All plankton ecosystems are driven by the input of solar energy (except the chemosynthetic forms), confining primary production to surface waters, and to geographical regions and seasons having abundant light. A secondary variable is nutrient availability. For example, although large areas of the tropical and sub-tropical oceans have abundant light, they experience relatively low primary production because they offer limited nutrients such as nitrate, phosphate and silicate resulting from large-scale ocean circulation and water column stratification.

## **Trophic Groups of Plankton**

Plankton can be divided into some functional or trophic level groups.

## Activity:

Dear student,

- 1. What do we mean by functional or trophic level groups of plankton?
- 2. Plankton can be broadly classified in to producer plankton and heterotrophic (consumers and decomposer/recycler) plankton. Please define each group before you pass on to read the following section.

**Producer plankton** are those capable of transforming inorganic nutrients  $(CO_2 \text{ and } O_2)$  into organic materials (e.g. carbohydrates) using either sunlight (**photosynthetic** plankton) or chemical energy (**chemosynthetic** plankton). These are therefore the primary producers in aquatic environments, which are equivalent to the "green plants" in terrestrial ecosystems. On the other hand, **heterotrophic plankton** are those which are not capable of converting inorganic substances into organic substances. The heterotrophic plankton can be either **consumer** or **decomposer (recyclers)**.

These major plankton categories (i.e. autotrophic and heterotrophic) are divided into functional or trophic level groups though the determination for some plankton may not be straightforward. For example, although most dinoflagellates are photosynthetic producers or heterotrophic consumers, many species are mixotrophic (i.e. both photosynthetic and heterotrophic) depending upon circumstances. The following are the major categories of plankton: **Phytoplankton, Zooplankton** and **Bacterioplankton**.

- Phytoplankton (from Greek *phyton*, or plant), autotrophic, prokaryotic or eukaryotic algae that live near the water surface where there is sufficient light to support photosynthesis. Among the more important groups are the diatoms, cyanobacteria, dinoflagellates and cocolithophores. Dear student, you have to remember much about algae from your Phycology course.
- Zooplankton (from Greek *zoon*, which means animal), small protozoans or metazoans (e.g. crustaceans and rotifers) that feed on other plankton. Eggs and larvae of some of the larger animals such as fish, crustaceans, and annelids are included here. Zooplankton are the initial prey item for almost all fish larvae as they switch from their yolk sacs to external feeding. Fish rely on the density and distribution of zooplankton to match that of new larvae, which can otherwise starve. Natural factors (e.g., current variations) and man-made factors (e.g. river dams) can strongly affect zooplankton, which can in turn strongly affect larval survival, and therefore fish breeding success.
- Bacterioplankton are bacteria and archaea which play an important role in remineralizing organic material down the water column.

#### Activity:

Dear student, please categorize each of the above trophic groups of plankton (phytoplankton, zooplankton and bacterioplankton) as primary producer, consumer or decomposer. Explain your answer.

## **Size Classes of Plankton**

Many planktonic organisms are microscopic and a few also comprise organisms covering wide range of sizes including large organisms. Plankton are often described in terms of size as summarized in the following table (Table 3.1).

Table 3.1. The plankton size cla	asses
----------------------------------	-------

Group	Size range	Examples
Megaplnkton		Metazoans such as jellyfish, ctenophores, salps and
	$2 \times 10^{-2} \text{ m}$	pyrosomes (pelagic tunicata), cephalopoda
	(20+ mm)	
Macroplankton		Metazoans such as pteropods, chaetognaths,
	$2 \times 10^{-3} \rightarrow 2 \times 10^{-2} \text{ m}$	euphausiacea (krill), medusae, ctenophores, salps,
	(2–20 mm)	doliolids and pyrosomes (pelagic tunicata), cephalopoda
Mesoplankton	$2 \times 10^{-4} \rightarrow 2 \times 10^{-3} \text{ m}$	Metazoans such as copepods, medusae, cladocera,
	(0.2 mm-2 mm)	ostracoda, chaetognaths, pteropods, tunicata, heteropoda
Microplakton	$2 \times 10^{-5} \rightarrow 2 \times 10^{-4} \text{ m}$ (20-200 µm)	Large eukaryotic protests, most phytoplankton, protozoa (e.g. foraminifera), ciliates, rotifera, juvenile metazoans- crustacean (e.g. copepod nauplii)
Nanoplankton	$2 \times 10^{-6} \rightarrow 2 \times 10^{-5} \text{ m}$ (2-20 µm)	Small eukaryotic protests, small diatoms, small flagellates,pyrophyta, chrysophyta, chlorophyta, xanthophyta
Picoplankton	$2 \times 10^{-7} \rightarrow 2 \times 10^{-6} \text{ m}$ (0.2-2 µm)	Small eukaryotic, protists, bacteria, chrysophyta
Femtoplankton	$< 2 \times 10^{-7} \text{ m}$ (<0.2 µm)	Marine viruses

## 3.3.2. Nekton and Benthic communities

Organisms such as fish that can swim against the water current and control their position are termed as **nekton.** Nektons are usually swimmers in the water column and they generally represent secondary productivity in aquatic ecosystems. On the other hand **benthos** are those organisms inhabiting the bottom of the aquatic habitat.

### **3.4.** Aquatic Ecology

## **3.4.1.** Abiotic Components

Abiotic factors such as temperature, precipitation, and light influence the distribution of organisms. The patchiness of the global biosphere illustrates how the different physical environments produce a mosaic of habitats. Some of the important abiotic factors that affect distribution of species have been described in section 1.2. in chapter 1.

## **3.4.2.** Functional Feeding Groups

### **General Autotrophic Groups**

Autotrophic organisms are producers that generate organic compounds from inorganic materials. These are largely phytoplankton (algae) that use solar or chemical energy to generate biomass from carbon dioxide. **Photosynthetic** organisms are the major autotrophs in aquatic ecosystems whereas **chemosynthetic** organisms (e.g. some bacteria) are largely benthic in aquatic ecosystems.

#### Activity:

Dear student, above we have seen that phytoplankton are largely the primary producers in aquatic ecosystems. Do you think that these are the only primary producers in aquatic ecosystems?

Aquatic rooted plants such as weeds and also some bacteria (photosynthetic and chemosynthetic bacteria) also contribute to aquatic primary production.

## **Heterotrophic Groups**

Heterotrophic organisms derive their organic nutrient need from autotrophic organisms either as consumers or decomposers. Consumers are largely

zooplankton and nektons such as fish whereas decomposers include some bacteria.

## Activity:

Dear student, what are the various trophic categories of bacteria in aquatic ecosystems from what we have discussed so far in relation to the trophic groups.

Primary production in the pelagic zone of the oceans is the result of photosynthetic activity of **phytoplankton**. Zooplankton graze on smaller phytoplankton. **Phagoplankton** are another form of heterotrophic forms of plankton assimilate dissolved organic material from the water. The oceanic food web is largely plankton-based whereas in freshwaters (e.g. some lakes, rivers and streams) food web weeds are also important bases in addition to phytoplankton. Zooplankton and phagoplankton are, in turn, consumed by small **invertebrates** and **fish**. Aquatic food web can be represented by the following figure (Fig.3.3).

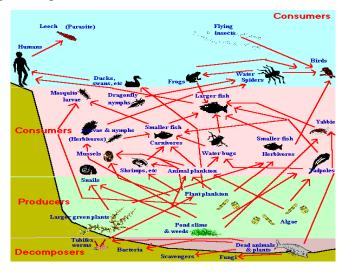


Fig. 3.3 General Representation of Aquatic food web

# Chapter Review Questions

Answer the following questions properly. Refer to the appropriate sections to confirm your answers

- 1. Define each of the following terms in relation to zonations in lakes: (Littoral, Limnetic, Profundal, Euphotic (Photic), Aphotic)
- Define the following terms in relation to zonations in marine habitats (Littoral, Intertidal, Oceanic, Pelagic, Euphotic, Aphotic, Abyssal plain, Benthic)
- 3. Give examples marine littoral marine habitats. Briefly describe each of these habitats.
- 4. What is the difference between autochtonous and allochtonous inputs in aquatic ecosystems? Give examples for each.
- 5. What are plankton, neckton and benthos in aquatic ecosystems?
- What are the differences between holoplankton and meroplankton? Give examples
- 7. What are the differences among producer, consumer and decomposer plankton? Give examples for each?
- 8. What are the differences between photosynthesis and chemosynthesis? Give examples of organisms carrying out each activity.
- 9. Distinguish between Zooplankton, Phagoplankton, Phtoplankton and Bactrioplankton with their functions and examples.
- 10. List down the seven size classes of plankton described in the chapter with at least on example
- 11. What are the major primary producers in aquatic ecosystems?Phytoplankton or rooted aquatic plants?
- 12. In which of the aquatic ecosystems (Oceans, lakes or rivers) are the rooted aquatic plants more important as primary producers?
- 13. What are factors that can affect the abundance and distribution of plankton in aquatic ecosystems?

## **Chapter 4: Water Pollution**

## Chapter Objectives:

At the end of this chapter you will be able to:

- Define water pollution
- Tistinguish between point and diffuse source pollutions of water
- Distinguish between the surface and ground waters
- This down the various examples of aquatic pollutants
- Explain the impacts or effects of the various types of pollutants to the aquatic environments
- Explain how forests affect water quality and quantity

# 4.1. What is Water Pollution?

### Activity:

When do you think that water is said to be polluted? Write down your answer on a small piece of paper.

There exist various definitions of water pollution. Some, for instance, define water pollution as: "the introduction by man, directly or indirectly, of substances or energy into the aquatic environments resulting in such deleterious effects as harm to living resources, hazards to human health, hindrance to aquatic activities, including fishing, impairment of water quality with respect to its use in agriculture, and often economic uses".

Others define water pollution as a "state resulting when substances are released into a body of water, where they become dissolved or suspended in the water or deposited on the bottom, accumulating to the extent that they overwhelm its capacity to absorb, break down, or recycle them, and thus interfering with the functioning of aquatic ecosystems".

# Activities:

- 1. What is surface water? Give some examples.
- 2. What is groundwater?
- 3. Does water pollution refer only to surface water or to both?

Given the various ways of defining water pollution, it, however, refers to the contamination of both the surface water and groundwater. Surface water includes the visible water resources, such as oceans, rivers and lakes, that are found on the exterior of the earth's crust. Groundwater, however, is a water resource found underground in rock structures called aquifers. Groundwater is important for recharge of surface waters and supplies much of drinking water. Though groundwater pollution is much less obvious than surface-water pollution, but is no less of a problem. Surface water resources are more vulnerable to pollution. Moreover, factors that lead to surface water pollution may not lead to groundwater pollution and vice versa. Also the management of groundwater pollution is more difficult.

# 4.2. Sources of Water Pollution

### Activity:

Can you list down the various possible sources that can cause water pollution?

Water pollution can occur due to natural or anthropogenic (i.e. human induced) factors. Natural factors such as dissolution of rocks and evaporation lead to increased salinity and introduction of heavy metals such as Pb, Hg, Cd and As. The high fluoride content in drinking water leads to conditions such as dental and bone fluorosis whereas the heavy metals are toxic both to human and the environment in various ways.

Industrialization and agricultural activities amalgamated with an alarmingly increasing human population are among the anthropogenic factors that significantly contribute to water pollution. According to the World Population Prospects (2008) the current (2010 G.C.) human population is estimated to be nearly 7 billion, which is projected to reach 9 billion by 2050. At present water pollution is becoming such a serious problem in that every continent, from the tropics to the once-pristine polar regions, is getting contaminated.

The human induced water pollution comes from a number of different sources. If the pollution is from a single source, such as an oil spill or a factory discharging its waste through a pipe into a water body, it is called point-source pollution. On the other hand, if the pollution is caused from many sources, it is called nonpoint-source (diffuse) pollution. Point-source pollution often affects the area immediately around the source. For example, when a tanker accident occurs, the oil spill is concentrated around the tanker itself. This is, however, less likely to happen with nonpoint source pollution since the pollutants enter the environment from many different places. Sometimes pollutions, such as nuclear or radioactive waste, may affect the environment hundreds of miles away from the source; this is called transboundary pollution.

## 4.3. Types of Water Pollutions and the Contaminants

A particular pollution source usually produces a mix of water pollutants. For instance, a wastes originating from industries could consist of chemicals such as heavy metals, oils, microorganisms, etc. Moreover, a given pollutant could come from more than one type of pollution sources. However, for the sake of simplicity we categorize types of water pollutions and the major contaminants as presented below.

### **1. Domestic and Industrial Pollution**

Domestic activities such as washing and toilet flushing, and industrial activities such as manufacturing processes in industries produce a wastewater that contains waste products collectively known as **sewage**. Sewage is thus a water-carried waste, in either solution or suspension, that is intended to flow away from a community. Wastewater is largely pure water and is characterized by its volume or rate of flow, its physical condition, its chemical constituents, and the bacteriological organisms that it contains.

#### Activity:

Take a moment and think of what various materials sewage is composed of. Please list down some of them.

Sewage practically contains various types of substances including the pharmaceutical drugs, papers, plastics, and other wastes humans flush down their toilets and factories. Moreover, it often carries harmful micro-organisms such as viruses and bacteria into the environment causing health problems such as hepatitis, typhoid, and cholera. Sewage especially from industries may also contain chemicals such as heavy metals including lead and mercury that are harmful to the health of many animals, including humans. Heavy metals draw attention in that their concentration increases high up in food chain, a condition known as bioaccumulation or bioamplification. The effect of heavy metals is thus highly pronounced at higher trophic levels such as in human being.

### Activity:

How do you think that sewage could be properly disposed in such a way that it may not cause serious water pollution? If suitably treated and used in moderate quantities, sewage can be a fertilizer: it returns important nutrients to the environment, such as nitrogen and phosphorus, which plants and animals need for growth. The trouble is, sewage is often released in much greater quantities than the natural environment can cope with. Untreated sewage can contaminate the environment and cause diseases such as diarrhea.

Sewage management or disposal is a major problem in developing countries as access to sanitary conditions and clean water in these areas is scarce. Sewage in developed countries is carried away from the home quickly and hygienically through sewage pipes to be treated in water treatment plants and ultimately disposed into the aquatic environments. However, the dumping of sewage into seas and oceans still remains a serious environmental problem especially in developed countries.

## 2. Agricultural Pollution

Agricultural activities cause the pollution of water through the addition of pesticides, herbicides and nutrients with surface run-offs as described below.

# **Pesticides and Herbicides**

Pesticides and herbicides are chemicals that are used in farming to control insects, weeds and fungi. These chemicals enter water bodies with run-offs causing poisoning of aquatic life such as fish. Subsequently, birds, humans and other animals may be poisoned if they eat infected fish. The high concern with these chemicals is that, similar to the heavy metals, tend to bioaccumlate in nature.

## Nutrients

Chemical fertilizers used by farmers add nutrients such as nitrogen (in the form of nitrates) and phosphorus (in the form of phosphates) to the soil which

when run-off into nearby lakes, rivers, or oceans cause an increase in nutrient levels of the water bodies. Nutrients are basically essential for plant growth and development. However, the excessively high nutrient enrichment of the water bodies causes a massive increase in the growth or bloom of algae or plankton, leading to a condition known as **eutrophication**. Eutrophication can be a problem to the aquatic habitats in various ways.

#### Activity:

Dear student, before you pass on to read the following part, please take out a piece of paper and try to write down a few points about the effects of eutrophication in aquatic habitats.

Excessive algal bloom or eutrophication disrupts normal ecosystem functioning and causes many problems. The following are some of the effects of eutrophication in water bodies:

- Excessive weed and algae growth in water can cause a contamination of drinking water and clog filters.
- The algae may use up all the oxygen in the water, leaving none for other aquatic life. Moreover, microorganisms can cause oxygen depletion when decomposing the dead algal body. This in turn results in the death of many aquatic organisms such as fish, which need oxygen in the water to live.
- The bloom of algae may also block sunlight from photosynthetic aquatic plants found at lower depth. Sunlight blocking also has an effect on visual dependent predators living at relatively lower depths.
- Some algae produce toxins that are harmful to higher forms of life. This can cause problems along the food chain and affect any animal that feeds on them. Birds and humans can get poisoned and even die when feed on poisoned fish.

It is important to bear in mind, however, that eutrophication is basically a natural process that can develop because of the vertical mixing of the water bodies (which upwells nutrients from the bottom) and with the ageing of the water bodies, often leading to high aquatic productivity including high fish production. It becomes catastrophic when accelerated because of the human induced activities.

### **3. Oil Pollution**

#### Activity:

Gil pollution is a major concern in marine waters such as oceans than in inland water bodies. Why?

Oil pollution is caused by oil spills from tankers, shipping, dumping from factories and surface run-offs. However, the latter three factors account for the larger proportion of oil pollution. Oil spills cause a localised problem but can be catastrophic to local aquatic wildlife such as fish and aquatic birds. Oil cannot dissolve in water and thus forms a thick layer in the water. It consequently suffocates fish, gets caught in the feathers of marine birds stopping them from flying and blocks light from photosynthetic aquatic plants.

#### 4. Atmospheric Deposition

Atmospheric deposition is the pollution of water caused by air. Anthropogenic activities such as coal mining and smelting of ores (e.g. sulfide) cause the pollution of air with products that would subsequently lead to the formation of acids such as sulfuric acids, carbonic acids and nitric acids as shown in the chemical reaction below. These acids will reach into the aquatic environments with the rain, called **acid rain**.

 $2\text{FeS}_2+7\text{O}_2+\text{H}_2\text{O} \longrightarrow 2\text{FeSO}_4+2\text{H}_2\text{SO}_4$ 

When acid rain pollutes aquatic habitats such as rivers and lakes, aquatic life is harmed. Write down the effects.

It is important to note that human activities can also cause direct acidification such as through addition of battery acid in to water bodies. Acidification of aquatic environments has a sterilizing effect on water as fishes become too weak to survive, and lose their capacity to reproduce normally.

# 5. Thermal Pollution

This is an increase in water temperature as a result of discharge of hot **effluents** from sources such as factories and power plants into the water bodies especially into the rivers or naturally caused by global warming. Global warming is a process where the average global temperature increases due to the greenhouse effect. The burning of fossil fuel releases greenhouse gasses, such as carbon dioxide, into the atmosphere causing heat from the sun to get 'trapped' in the earth's atmosphere and consequently the global temperature rises.

## Activity:

What measures do you think should be taken in order to revert the current situation of rising global warming?

An increase in water temperature can result in the death of many aquatic organisms and disrupt many aquatic habitats. For example, it can cause bleaching of coral reefs around the world. Coral reef bleaching is when the coral expels the microorganisms of which it is dependent on. This can result in great damage to coral reefs and subsequently, all the marine life that depends on it. Moreover, it reduces the amount of dissolved oxygen in the water, thus also reducing the level of aquatic life that the aquatic environment can support including fish.

### 6. Suspended Matter Pollution

Suspended matter in water bodies basically consists of clay, silt, sand, organic compounds, plankton and other microscopic organisms. Such particles vary in size from approximately 10 nm in diameter to 0.1 mm in diameter, although it is usually accepted that suspended matter is the fraction that will not pass through a pore diameter size of 0.45  $\mu$ m filter.

## Activities:

- 1. Please take a moment, think of, and try to write down the origin of suspended matters and how they reach water bodies.
- 2. What do you think are the possible effects of suspended matter in aquatic habitats?

Suspended matter often originates from surface of the catchment area, eroded from river banks, lake or ocean shores and resuspended from the bed of the water body. Suspended matter can be detrimental to the aquatic environments in various ways. For instance,

- Suspended matter may be responsible for transporting pollutants such as heavy metals.
- The suspended matter causes the water to become cloudy limiting the depth of sunlight penetration. This hampers aquatic photosynthesis which in turn can disrupt the functioning of the whole aquatic ecosystem.
- The suspended particles can cause siltation at the bottom which is harmful to the benthic aquatic life.
- Toxic chemicals suspended in water can be harmful to the development and survival of aquatic life.

## Activities:

- 1. What do you think can be the mitigation measures for reducing suspended matter loading into the aquatic environments from the catchment areas?
- 2. Can you explain the roles of aforestation and reforestation in this regard?

When land is cleared of forests, it not only destroys the habitat, but also it can affect the area in other ways. The cleared land becomes exposed, without roots of plants to hold on to the soil, wind and rain will move large amounts of soil from the ground into water bodies, polluting the water.

## 7. Radioactive wastes pollution

The radioactive (nuclear) wastes largely originate from developed countries and carried around the world when dumped into the sea. The following are some of the major sources of nuclear (radioactive) wastes:

- Nuclear-fuel reprocessing plants such as in northern Europe (England & France) are the biggest sources of man-made nuclear wastes in the surrounding ocean. Radioactive wastes from these plants have been reported to pollute the down stream countries such as Norway and Ireland. Reports also indicate that traces of radioactive pollution have been found as far away as Greenland.
- Mining and refining of uranium and thorium are also causes of marine nuclear wastes.
- Radioactive wastes are also produced in the nuclear fuel cycle which is used in many industrial, medical and scientific processes.

#### Activity:

Dear student, radioactive wastes are often watched out with great alarm. Why do you think that it is so?

Nuclear wastes can have serious detrimental effects on aquatic habitats especially the marine habitats which are the main targets. They can cause

cancer and other diseases at lower concentrations and death at higher concentrations. Nuclear wastes can also be threat to the groundwater when injected deep into the earth as an alternative way of dumping them.

### 8. Alien (exotic) species

Most of the time our perception of water pollution involves things like sewage, toxic metals, or oil spill etc described above from 1 to 7 under section 5.3. However, the introduction of alien species into a given water body can cause a serious problem both on the organisms naturally living in that water body and the aquatic habitats. Alien species (sometimes known as invasive species) are animals or plants from one region that have been introduced into a different ecosystem where they do not belong. Outside their normal environment, they have no natural predators, so they rapidly run wild, crowding out the usual animals or plants that thrive there. Alien invaders can cause economic loss when they affect the aquatic habitat or its biota.

A fish known as common carp has been introduced to some of the Ethiopian waters but are generally described invasive in most of the countries.

## Activity

Can you give more examples of alien species in water bodies with explanation of their impacts?

## 4.4. Forests and Water Quality

### Activities:

- 1. Do you think that having a forest cover around water sources improve or deteriorate water quality?
- Before you proceed to reading the next section, take out a piece of paper land try to jot down some points in which forests could improve or deteriorate water quality.

Forests make a significant contribution to maintaining high water quality in watersheds by preventing soil erosion. Forests are more effective than other types of land cover in preventing erosion as roots, undergrowth and forest litter trap sediment. Especially on slopes, trees play a key role in preventing landslides and downward soil movements, lessening the impact of raindrops with their lower canopy leaves. Pollution from diffuse sources i.e. non-point source pollution, such as industrial and agricultural activities, can be reduced by maintaining forests in riparian zones along watercourses.

In contrast, deforestation increases the flow of surface water and transports sediment to streams, silting them up and affecting water quality downstream. Forests can protect watersheds from pollution, caused by chemicals from agriculture and industry, or heavy concentrations of organic matter, which cause eutrophication. The United Nation's Food and Agriculture Organisation (FAO) maintains forests as the safest land-use type in drinking-water catchments, as forestry does not normally involve the use of pesticides or fertilisers.

Thus, as population growth increases concerns about depleting freshwater resources increases calling for policymakers to consider integrated water management plans to incorporate forests. The need to halt deforestation is most often heard in the context of increased carbon emissions contributing to global warming. But as scientific knowledge about the role of forests in managing water, consensus is emerging that tackling the problem is key to securing quality water supplies too.

#### Activity:

Forest cover upstream a river has no impact on the quantity of water in the river. True or False? Take out a piece of paper and write down your reasons.

#### A Module for Aquatic Sciences and Wetland Management (Biol 302)

While the benefits of forests in providing good water quality are generally accepted, controversies exist over how much they affect water quantity. The argument traditionally put forward is that conserving forest cover or afforesting upstream watersheds would improve water availability in lowland areas, where demand from households, industry and agriculture is greatest. Forests function like a sponge, regulating the water cycle by absorbing rainfall and releasing it regularly, avoiding droughts and floods. However, more recent reports challenge this assumption, arguing that tree cover can reduce water flow, especially in arid areas. Forests themselves are major consumers of water: the FAO estimates that up to 35% of rainfall is intercepted and evaporated by tropical forest canopies without contributing to soil water reserves.

# **Chapter Review Questions**

Answer the following questions properly. Refer to the appropriate sections to confirm your answers

- 1. What is water pollution?
- 2. What are the differences between point source and diffuse source pollution? Give examples.
- 3. What is transboundary water pollution? Give example.
- 4. What is surface water? Groundwater?
- 5. What are the different examples of water pollutants? List them down.
- 6. Write down the effects of the various pollutants?
- 7. Is the introduction of alien species to another water body pollution or not? Why?
- 8. How do forests affect water quality? Water quantity?

# **Chapter 5: Water Quality Assessment**

## **Chapter Objectives:**

At the end of this chapter, you will be able to:

- The Water quality
- Tell the purposes of measuring water quality
- List factors affecting water quality
- Tistinguish between water quality measurement guidelines and standards
- This down the various parameters used in measuring water quality
- The some of the physico-chemical water quality parameters
- Describe some of the biological water quality parameters
- Mention some of the biological scores and biological indices used in water quality assessments
- Mention the basic requirements in designing surface water sampling program.
- Tell filed work safety requirements in water quality sampling
- Distinguish between grab samples and composite samples of surface waters.

# 5.1. Water Quality

Owing to the complexity of factors determining water quality and the purpose of water quality requirement, it can be difficult to give simple definitions for water quality. Nevertheless, water quality can be defined as "a measure of the condition of water in terms of one or more of its physical, chemical and biological characteristics relative to the intended use". Water quality depends on the local geology and ecosystem, as well as human uses such as sewage dispersion, industrial pollution, use of water bodies as a heat sink, and overuse. It is most frequently measured by reference to a set of guidelines and standards against which compliance can be assessed as described below in section 6.2.

There are many purposes or intended uses of water quality requirements among which drinking purpose is one. Dear student, before you pass on to reading the following parts, please take out a piece of paper and try to jot down some other ways in which water quality is required than for drinking purpose.

Water quality requirement is generally applicable in various purposes, such as drinking water supply, industrial use, agricultural (irrigation) use, swimming, boating, and aquatic life and fisheries.

# 5.2. Water Quality Assessment Parameters

# Activity:

Dear student, in section 6.1 above, we have seen the definition of water quality and the purposes of water quality requirements. Please, now try to write down, on a piece of paper, how you understand the concept of water quality assessment.

Water quality assessment refers to the overall processes of evaluation of the physical, chemical and biological nature of water in relation to natural quality, human effects and intended uses, particularly uses which may affect health of the aquatic system itself.

## Activity:

Dear student, we are now proceeding to a discussion on water quality assessment. Before that, can you please take a moment and try to write down factors that can influence aquatic ecosystems water quality?

There exist a large number and complex factors that determine water quality, giving us large choice of variables used to describe water quality in

quantitative terms. The appropriate choice of variables for any water quality assessment depends on the objectives of the assessment. Broadly water quality assessments can be divided in to two categories: use-oriented and impactoriented. Use-oriented assessments test whether water quality is satisfactory for specific purposes, such as drinking water supply, industrial use, agricultural (irrigation) use and aquatic life and fisheries.

Many water uses have specific requirements with respect to physical, chemical or biological factors. Thus the quality of water required for a prescribed water use is often defined by guidelines (recommended concentrations) or standards (mandatory concentrations) or maximum allowable concentrations of the contaminants. The World health organization (2008) of the United Nations (UN) has guidelines and standards for various water uses though the concentrations for some variables could vary from country to country.

Variables of water quality can also be selected in relation to pollutant sources such as sewage and municipal wastewater, agricultural activities, industrial effluents and emissions, atmospheric sources, etc.

## Activity:

Dear student, do you think that Ethiopia has water quality standard or guidelines for drinking water, fisheries and aquatic life? What do you think are the implications?

Basically a continuous measurement of water quality parameters is important but in practice this is impossible for financial, technical and logistic limitations. Thus discrete samples because such samples that constitute only a minute fraction of the whole body of water under investigation should be used, and because they are only representative of conditions at the particular time of sampling the interpretation of data arising from such samples requires great care. Generally, factors used in water quality assessment can be categorized as physico-chemical and biological factors as described below in sections 6.2.1 and 6.2.2.

#### Activity:

Dear student, aquatic ecosystem water quality does not only need to be assessed but also need to be monitored. How do you think that water quality assessment differs from water quality monitoring?

#### **5.2.1.** Physico-chemical Parameters

The physico-chemical assessment is usually based on a comparison of the measurements made with water quality criteria or with standards derived from such criteria. Some of the physico-chemical parameters such as temperature, pH, dissolved oxygen, conductivity, water turbidity or transparency can be made simply on site in direct contact with the water source in question. These are measured using portable water test kits. If portable meter kits are not available, it is also possible to measure some parameters such as dissolved oxygen and conductivity using lab procedures.

Others such as total biochemical oxygen demand (BOD) suspended solids (TSS), total dissolved solids (TDS), nutrients such as phosphates, nitrates, nitrites and ammonia, and metallic and non-metallic elements are necessarily measured in a laboratory setting. These require a water sample to be collected and preserved before the analysis is done in the laboratory. Below only some of the physico-chemical parameters used in the assessment of water quality are discussed.

#### 1. Turbidity

Turbidity is a measure of the extent to which light is either absorbed or scattered by suspended material in water. It can be measured by using a device known as turbidimeter. This instrument measures the amount of scattered light in a water sample, and in general scattering intensity increases with particle concentration.

The preferred unit to express turbidity is the nephelometric turbidity unit (NTU). The turbidity of a water *in-situ* (i.e. on site) can also be indirectly inferred from measurements of water transparency.

#### 2. Water Transparency

Water transparency is measured using a secchi disk. Secchi disk is a circular disc of usually 20-30 cm in diameter and often painted with black and white sectors (See Fig. 6.1. below). However, the disc diameter does not affect the measurement of water transparency.

Activity:	
The What do you think is a secchi disc that is used to measure water	
transparency?	

Water transparency is measured by lowering a secchi disc on a calibrated cable into the water until it just disappears and then retrieved until it reappears. The depth at which it reappears during retrieval is recorded as a depth of water transparency or secchi depth. Transparency is primarily used as an estimation of primary productivity or phytoplankton biomass.





Fig 6.1. (a) A secchi disc with its cable (b) A secchi disc lowered into water body

### 3. Temperature

Temperature is an important parameter in natural surface water systems. Temperature of surface waters governs to a large extent the biological species present and their rates of activity. Temperature has an effect on most chemical reactions that occur in natural water systems. Temperature also has a pronounced effect on the solubility of gasses in water. An increases water temperature favours the conversion of ammonium ion  $(NH_4^+)$  in to ammonium  $(NH_3)$  which is toxic to the aquatic life including fish. Temperature is often measured by a digital temperature meter.

## 4. pH

pH is the way of expressing the hydrogen ion activity as a measure of acidity of the water. At a given temperature the intensity of the acidic character of a solution is indicated by pH as:  $pH = -\log [H^+]$ . PH scale is usually represented as ranging from 0 to 14, with pH 7 at 25°c representing absolute neutrality, less than 7 represents acidity and greater 7 represents basicity.

#### Activity:

Why do you think that pH measurement is important in the study of water quality?

pH of the aquatic habitats could vary on a daily basis. During the day time (when concentration of  $CO_2$  is relatively less due to more photosynthesis) pH may rise and during night time (when  $CO_2$  concentration is relatively high due to less photosynthesis) it may fall beyond the optimal level and that, in turn, can increase the concentration of the toxic ammonia (NH<sub>3</sub>). Water pH is measured on site using digital pH meters.

Among the physico-chemical parameters of water quality we have seen so far, which ones affect the concentration of toxic ammonia? Explain.

# **5.** Conductivity

Conductivity is a measure of the ability of the aqueous solution to conduct an electric current.

# Activity:

Q. What components of water are responsible for water to conduct an electric current? Thus, conductivity indirectly measures what?

Water conductivity depends on the presence of ions or salts, their concentration and mobility, and temperature. It is measured using conductivity meter on site and expressed as  $\mu$ mhos/cm or  $\mu$ S/cm. Conductivity is measured as an estimate of dissolved charged atoms or molecules. It is thus used to estimate the total dissolved solids TDS (in mg/L) by multiplying it by a certain conversion factor. Pure water often has less conductivity than polluted water.

# 6. Nitrogen

Nitrogen is an essential nutrient for algal growth. Nitrogen in water bodies can be measured in the form of nitrogen containing compounds such as ammonia  $(NH_3)$ , nitrate  $(NO_3^-)$  and nitrite  $(NO_2^-)$  following standard laboratory procedures. It is expressed as  $\mu g/L$  or mg/L. In the presence of oxygen, ammonia can be converted by microorganisms known as nitrosomonas to nitrite, which in turn is oxidized by nitrobacter to nitrates as shown below.

 $NH_3 + O_2$  <u>Nitrosomonas</u>  $NO_2^- + 3H^+$  <u>Nitrobacter (+ O\_2)</u>  $2NO_3^-$ 

- 1. The biological process of conversion of ammonia (NH3) into nitrite
- $(NO_2^-)$  and then into nitrate  $(NO_3^-)$  by bacteria is known as what?
- 3. What do you think are the sources of nitrogen in the water bodies?

# 7. Phosphate

Phosphorus, together with nitrogen is an essential nutrient for algal growth, and when in excess it is one of the leading causes of eutrophication. The primary sources of phosphorus in natural systems include wastewater treatment facilities, runoff of fertilizer from agricultural operations, detergents and some natural sources. It is expressed as  $\mu$ g/L or mg/L.

## Activity:

In what forms of compounds do you think that phosphorus can be found in natural waters?

Orthophosphates and polyphosphates are the most common forms of inorganic phosphorus found in natural waters. Orthophosphates contain a single phosphorus molecule, and common orthophosphates include trisodium phosphate (Na<sub>3</sub>PO<sub>4</sub>), disodium phosphate (Na<sub>2</sub>HPO<sub>4</sub>), monosodium phosphate (NaH<sub>2</sub>PO<sub>4</sub>), and diammonium phosphate ((NH<sub>4</sub>)<sub>2</sub>HPO<sub>4</sub>). Polyphosphates contain multiple phosphorus molecules, and examples include sodium hexametaphosphate (Na<sub>3</sub> (PO<sub>3</sub>)<sub>6</sub>), sodium tripolyphosphate (Na<sub>5</sub>P<sub>3</sub>O<sub>10</sub>), and tetrasodium pyrophosphate (Na<sub>4</sub>P<sub>2</sub>O<sub>7</sub>). These are measured using standard laboratory procedures to give a measure of phosphorus in water.

# 8. Dissolved Oxygen (DO)

Natural levels of dissolved oxygen in surface waters range from 7 mg/L to 14 mg/L, depending on temperature, salt concentration, and the amount of biodegradable organic matter.

On a small piece of paper, please try to write down how factors such as water temperature, salt concentration and the amount of biodegradable organic matter affect the amount of dissolved oxygen in the water.

When organic pollution is present, for example, due to a combined sewer overflow, microorganisms in the water utilize the available oxygen to convert the organic material to cell mass and carbon dioxide. As a result, the dissolved oxygen concentration can drop to levels significantly below 7 mg/L. Dissolved oxygen in the natural waters can be measured directly on site using appropriate digital oxygen meter or in the lab using titration methods such as Winkler method.

## 9. Biochemical oxygen demand (BOD)

This is measure the amount of organic pollution in terms of the amount of oxygen required by microorganisms to biologically degrade organic wastes. Complete stabilization of a waste by microorganisms requires too long incubation period; therefore, the 5-day period has been accepted as a standard. The 5-day BOD (known as BOD<sub>5</sub>) is the total amount of oxygen consumed by microorganisms during the first 5 days of biodegradation. Samples are incubated at 20°C in darkness to prevent algae from adding oxygen to the air tight bottle. The BOD of the water is given by an expression:

<sup>Therefore</sup> BOD =  $DO_{t0} - DO_{t5}$  where  $DO_{t0}$  is the amount of dissolved oxygen (mg/L) of the water at time t = 0 and  $DO_{t5}$  is the amount of dissolved oxygen (mg/L) of the water after 5 days. The amount of dissolved oxygen during the initial ( $DO_{t0}$ ) and dissolved oxygen after 5-days incubation ( $DO_{t5}$ ) are measured following standard laboratory procedures.

### 10. Chemical oxygen demand (COD)

The Chemical Oxygen Demand (COD) is the amount of oxygen needed to chemically oxidize organic wastes in the water under investigation. In the COD test, a strong chemical oxidizing agent is used to oxidize the organics. The primary advantage of COD over BOD is that it is relatively fast, taking 2 to 3 hours, whereas BOD requires 5 days to complete. Another difference in the test methods is that BOD is a biochemical process as measured by the ability of microbes to degrade the organics, whereas COD is purely a chemical process.

### 5.2.2. Biological Parameters

Aquatic organisms have preferred habitat requirements with respect to the physical, chemical and biological conditions. Variations in one or more of these conditions can result in reduction in species numbers or a change in species dominance or total loss of sensitive species by death or migration. This can be employed to measure water quality of aquatic habitats in one of the two main approaches: methods based on 'indicator' organisms and methods based on community structure.

An indicator organism is a species selected for its tolerance or more frequently for its susceptibility to various types of pollutions or its effects. The various groups of organisms used as indicators of water quality include bacteria, algae, macroinvertebrates, protozoa, macrophytes and fish. However, the use of each group of organisms has advantages and limitations. In streams, rivers, and lakes, the diversity of fish and insect species provides a good measure of water quality.

Various **biotic scores** or **biotic indices** (biotic indexes) are used in order to determine whether the measurement of a certain group of organisms indicate pollution or in order to determine the water quality of the sampled water body.

In this course, however, only three biological measurements namely bacteriological, algal (chlorophyll a) and benthic macroinvertebrates will be presented and discussed with their specific biotic scores or indices.

### 1. Bacteriological Analysis

This is a microbiological analytical procedure of analyzing water to identify the type or estimate the number of bacteria present in the water sample in the study of water quality. Bacteriological analysis of water can have two targets: analysis for the indicator organisms or analysis for the pathogens that might cause concern. Indicator bacteria include non-specific coliforms such as *Escherichia coli* and *Pseudomonas aeruginosa* that are very commonly found in the human or animal gut and which, if detected, may suggest the presence of sewage.

### Activity:

Though the bacteriological analysis of water aims two targets, in most bacteriological analysis of water the primary analysis is for indicator bacteria rather than the pathogenic bacteria. Why do you think that this is so?

Indicator bacteria are used because even when one is infected with more pathogenic bacteria, more indicator bacteria are excreted than the pathogens. It is thus logical to deduce that if indicator bacteria levels are low, then pathogen levels will be very much lower or absent, and conversely.

#### Activity:

In the above paragraph it has been mentioned that analysis for the indicator bacteria is more preferable than for the pathogens. Do you think that there is a situation when we have to go for pathogen analysis? Explain.

When indicator organisms levels exceed specific sets, analysis for pathogens may be undertaken using specific culture methods or molecular biology. Bacteriological analysis of water is usually performed using culture, biochemical and sometimes optical methods. Some of the various methods that can be applied in the bacteriological water quality analysis include plate count, multiple tube method, ATP testing, membrane filtration and pour plates. In plate count method bacteria grow in colony on a nutrient medium so that the colony becomes visible to the naked eye and the number of colonies on a plate can be counted.

### Activity:

What is a culture medium for bacteria? How many different types of bacterial culture media do you know?

A culture medium is a substance containing nutrients in which bacteria or other microorganisms or tissues are cultivated for scientific purposes. Typical media used in bacteriological water quality analysis include Plate count agar for a general count or MacConkey agar to count gram-negative bacteria such as *Escherichia coli* (*E.coli*).

### Activity:

In bacteriological water quality analysis, if you discover a large number of coilform bacteria such as E. coli, what kind of pollutant do you expect to have polluted the water? Explain why.

# 2. Chlorophyll a Analysis

Chlorophyll a is the most abundant and important pigment which generally constitutes 2 to 5% of the dry weight of an algal cell. Thus chlorophyll a is often measured to give an approximate indication of total phytoplankton biomass thus the trophic (productivity) status of the water body that could be

caused due to nutrient enrichment such as nitrates and phosphates. The higher the chlorophyll concentration is the higher the abundance of the phytoplankton, and conversely.

# Activity:

- 1. In section 1.1.1. of this module, we have discussed about the productivity of the lentic (still) water bodies. What is a Eutrophic lake?
- 2. Which types of pollutants (discussed in chapter 5 of this module) accelerate the eutrophication of lakes?
- 3. What are the effects of excessive increase in lake primary productivity or hypereutrophication?

Chlorophyll a samples are collected and transported to laboratory in black or translucent bags. It is processed immediately up on arrival in the laboratory following standard procedures (e.g. Clesceri *et al.*, 1998).

# Activity:

Why should the chlorophyll samples be kept in dark or translucent bags during transportation from field back to the laboratory?

At the end of laboratory procedures, the amount of chlorophyll a is measured using various methods. However, a method known as spectrophotometery is much commonly used. In this method the amount of light absorbance by chlorophyll a solution is measured using an instrument known as spectrophotometer. Finally the absorbance values are converted into the chlorophyll a concentrations using standard formula:

Chlorophyll a =  $(26.73 (663a-665b)V2)/(V1) (L) \text{ mgm}^{-3}$ 

Where,

V1 = Volume of sample (m<sup>3</sup>)

V2 = Volume of extract (L)

L = Light path length of cuvette (cm)

The value 26.7 = the absorbance correction. (Source: Bartram and Balance, 1996)

### Activity:

The Dear student, you have now understood the purpose and the processes of sampling and measuring chlorophyll a. Finally after you calculate the chlorophyll a concentrations using the above formula, how will you make use of it to estimate the trophic status of the water body from which the chlorophyll a is sampled?

The trophic status of a water body is estimated from chlorophyll a concentrations in reference to standard trophic classification schemes (See Appendix 3)

#### **3.** Benthic Macroinvertebrates

Benthic macroinvertebrates are various groups of invertebrates including flatworms (e.g. planaria), mollusks (e.g. snail) and mainly insects (e.g. caddisflies, dragonflies, etc) that inhabit the floor of the aquatic habitats. These organisms have differing tolerance to water pollution impacts. Some are easily susceptible or sensitive to water pollution, some are partly sensitive and others are tolerant of water pollution impacts (See Appendix 1).

### Activity:

Three categories of macroinvertebrates are listed in appendix 1 according to their water sensitivity to water pollution. If you are given a task to assess water quality of a given lake or river using macroinvertebrates as parameter, which of the three categories of the macroinvertebrates are you going to look for? Why? In assessing any impact of pollution in a given water body using macroinvertebrates one has to collect the organisms following standard field procedures. A kick net or dip net is often used to collect the macroinvertebrates. After collection the macroinvertebrates are sorted usually in the field and then transported to laboratory preserved in 70 % alcohol for identification (using identification keys e.g. Bouchard, 2004) and enumeration.

# Activity:

In the above paragraph we have mentioned that the macroinvertebrates are identified and enumerated after collection. Then how are you going to use the data to interpret into the status of water quality from which they are collected? Think carefully about this before you pass on to read the following paragraphs.

Different biological indexes and scores of macroinvertebrates are used to interpret the macroinvertebrate data into water quality. Two biological indices namely EPT index and the Chandler biotic index and one scoring system known as the Biological monitoring working party (BMWP) score are attached in Appendix 2.

# Activity:

By referring to the biological indices and the score of macroinvertebrates in Appendix 2 briefly describe how they are similar and different.

# 5.2.3. Sampling of Surface Waters

# 5.2.3.1. Designing Sampling Programs

In designing water quality sampling programs various factors should be taken in to account. Fir instance, factors such as sampling techniques, the timing and frequency of timing, procedures related to sample collection, transport and analysis should be considered.

Ecological methods of water quality assessments can use a wide range of sampling techniques. These include:

- @ Qualitative technique-e.g. selection of macrophytes by hand
- Semi-quantitative technique-e.g. selection of benthic organisms using a standardized hand net technique
- Fully quantitative technique-e.g. using bottle samples for plankton or grab samples for benthic organisms.

### Activity:

In water quality sampling, do you think that sampling should be made for an extended period of time? Why?

Sampling of parameters, such as macroinvertebrates, is preferable during dry season in tropical climate such as Ethiopia as this timing gives representative samples of the organisms. Most of the time in the study of water quality, the primary goal is to assess the influence of human actions, not the effect of natural variation through time, on aquatic habitats. Thus samples should be collected during a relatively short period.

Moreover, sample collectors should take into account and apply all the procedures associated with the collection and transport of samples to prevent the deterioration of the samples. In general, a well planned water quality sampling program should have checklist of various items to make sure that no equipment or chemical required for sampling is missing. The water sampling field work checklist should include the following important elements among others:

- Sampling materials
- Documentation materials

- On-site test materials
- Safety materials
- Transport materials
- Calibration of meters and other equipment

# Activity:

 For the basic elements of water quality sampling checklist listed above try to list down some examples of materials that need to be included.

# 5.2.3.2. Safety in the Field

During water sampling personnel (i.e. people working the sampling) may encounter a wide range of hazards. For example:

- The Access to the sampling stations may involve dangerous landscape
- The water to be sampled may be highly contaminated with various pollutants
- The possibility of slipping and injury while wading in streams to take water samples, etc.

# Activity:

Dear student, now we have seen about the hazards that await us while we go out for field work to take water samples for water quality assessment. So, before you proceed to the next part, please take a moment and try to jot down what safety cares one should take during water sampling.

Thus, while leaving for filed work to take water samples one should have and obey the following safety practices:

Consistent use of suitable protective clothing such as rubber gloves to protect against contaminants.

- Training on the awareness of potential hazards and how to deal with them such as on water safety and first-aid.
- The Having a first aid kit carried at all times

# 5.2.3.3. Hydrological Measurements

During water quality sampling hydrological measurements should be taken since they are essential for the interpretation of water quality data. This is because variations in hydrological conditions have important effects on water quality.

# Activity:

Please give some examples of hydrological conditions that should be recorded during water quality sampling.

Hydrological factors such as discharge (i.e. the volume of water passing through a cross section of river in a unit time, m<sup>3</sup>/second), the velocity of water flow (m/second), turbulence, water depth, rainfall, wind, erosion, etc are some of the factors that need to be recorded during water sampling.

# 5.2.3.4. Types of Samples taken from Surface Waters

Two different types of samples can be taken from rivers, lakes and similar surface waters. These are Grab samples and Composite samples. Grab samples are the simplest type taken at a selected site, time and depth. These are also known as "spot" or "snap" samples. Composite samples, also known as integrated samples, are made of several different parts of samples. The following are examples of composite samples:

- Depth-integrated sample: combining samples taken at various depths
- There-integrated sample: combining samples taken at various sites

Time-integrated sample: combining samples taken at different times

The type of composite sample to be taken is determined by the objective of sampling. Generally, in water quality sampling programs, standard guidelines (e.g. Bartram and Balance, 1996) should be followed in collecting samples for physico-chemical and biological parameters

# Chapter Review Questions

Answer the following questions properly. Refer to the appropriate sections to confirm your answers

- 1. What is water quality?
- 2. What are the purposes of measuring water quality?
- 3. What are factors that affect water quality?
- 4. List down the various physico-chemical parameters used to measure water quality.
- 5. Explain how each of the various physico-chemical parameters can be used to measure water quality.
- 6. What is Biochemical oxygen demand (BOD)? How does it differ from the chemical oxygen demand (COD)?
- 7. What is the difference between water transparency and turbidity? How do we measure each?
- 8. Why is pH important in measuring water quality?
- 9. What are examples of biological parameters we can use to measure water quality?
- 10. What does Bacteriological analysis help in water quality measurement? Give examples.
- 11. How does chlorophyll a measurement help in assessing water quality?
- 12. What are the benthic macroinvertebrates? How are they used in water quality assessment?
- What are biological indices or scores in water quality assessments? Give examples.
- 14. What are the basic elements of a field checklist of well planned water sampling program should include?
- 15. What is field safety during water sampling? Give examples
- 16. What are the various hydrological parameters that should be recorded or measured in water quality assessment?

# **Chapter 6: Aquatic Resources**

# **Chapter Objectives:**

At the end of this chapter you will be able to:

- Explain what is meant by fisheries
- Tistinguish between finfish and shellfish
- List the major groups of finfish
- Give examples of shellfish
- Tell the taxonomic hierarchy of finfish
- Tiscuss about the various categories of Ethiopian fish
- This the economically important families of Ethiopian fish
- Explain the reason for the underdevelopment of Ethiopian capture fishery and aquaculture
- Tiscuss about the past aid or assistances given to Ethiopian fishery
- Tell the current status of Ethiopian fishery

# 6.1 Fish and Fisheries

Dear student, let us now start the topic by defining fishery (fisheries) before we go on the general description of fish.

# Activity:

Take a moment and try to distinguish between fish and fisheries. Are the two terms similar or different?

Fishery (fisheries) is a business or an activity of fishing. It comes in two forms namely capture fishery and aquaculture. Capture fishery is the practice of catching fish from natural water bodies using various techniques for commercial or recreational purpose. Aquaculture is, however, the growing or farming of fish (or other beneficial aquatic organisms) in the natural or artificial water bodies mainly for food or commercial purpose.

### Activity:

Dear student, can you remember about fish from your preparatory biology courses? What are fish?

The term fish is often used to refer to the aquatic vertebrates with fins as appendages and gills as respiratory structures. These are specifically known as finfish. In fishery the term fish is also used to include aquatic invertebrates such as mollusks (e.g. squid and oyster) and crustaceans (e.g. lobster and crab) that are consumed by humans for protein supply. These are specifically known as shellfish (See Fig 7.1 below).



Fig 7.1 (a) Squid (mollusk) (b) Lobster (crustacean) (c) Crab (crustacean)

# Activity:

Which of the two forms of fish (finfish or shellfish) can be found in Ethiopian water bodies? Explain.

Shellfish are almost entirely marine forms whereas finfish inhabit both the freshwater and marine habitats. The taxonomic hierarchy of finfish can be represented as shown below:

A Module for Aquatic Sciences and Wetland Management (Biol 302)

- Kingdom: Animalia
- Phylum: Chordata
- Subphylum: Vertebrata
  - **Fish**: there are six classes of fish
    - Class: Ostracoderms
    - Class: Cyclostomata
    - Class: Placodermi
    - Class: Acanthodi
    - Class: Chondrichthyes (cartilaginous fish)
    - Class: Osteichthyes (bony fish)

# 1. The jawless (agnathan) fish

#### Activity:

Which of the fins are paired? In which of the fish groups do we find these types of fins?

These are primitive fishes that lack jaws and are thus also known as agnathan fish. They lack the paired fins and have notochord instead of vertebral column. They are largely extinct (e.g. ostracoderms) and some are extant (cyclostomes). Cyclostomes have suctorial circular or round mouth and include two living groups: Lampreys and Hagfishes. The Lampreys are blood sucking (parasitic, usually on other fish), both marine and freshwater forms. The hagfishes are scavengers usually inhabiting marine habitats.






Fig 7.2 (a) Sea lampreys (*Pteromyzon marinus*) (b) Atlantic hagfish (*Myxine glutinosa*)

### 2. The Jawed (gnathostomatan) Fish

This includes the rest of the four fish classes (Placodermi, Acanthodi, Chondrichthyes and Osteichthyes). Placodermi and Acanthodi are extinct whereas chondrichthyes and osteichthyes are extant groups. These are fish with jaws and are thus also known as gnathostomatan fish. In contrast to the agnathan fish, these possess paired fins. Fishes of the extinct class Placodermi were the first vertebrates to develop jaws and paired fins. A branch of Placodermi probably gave rise to the two main modern classes of fish: the cartilaginous and bony fish.

# 2.1. The Cartilaginous Fish

The cartilaginous fishes include two major subgroups namely the elasmobranches (such as sharks, rays, skates) and the holocephalans (such as chimaeras or ratfish). The cartilaginous fish are distinguished from the bony fish by their cartilage endoskeleton, lack of swim bladders, lack of a gill covering (operculum) and possession of teeth-like placoid scales. The cartilaginous fish have a rough or a sand paper quality as a result of their teeth-like placoid scales. They are almost exclusively marine in distribution.

# 2.2. The Bony Fish

### Activity:

Dear student, so far we have seen two major categories of finfish: the agnathan fish and the cartilaginous fish. Now, before you pass on to read the following sections take out a piece of paper and try o write down how the bony fishes can be distinguished from these two forms of fish.

Bony fishes are distinguished from other living fishes by their possession of bony skeletons and a swim bladder which functions as a float or, in a few fishes, as a lung. They also possess a bony gill cover known as operculum. The bony fishes are divided into two major subgroups: sarcopterygian and actinopterygian bony fishes. The Sarcopterygian bony fishes include the fleshy finned fish with a central bone supporting the fins. It is further subdivided into two subgroups: Dipnoi (Lungfishes) and Crossopterygii (e.g. Coelacanth).

### Activity:

What do we mean by the fleshy and rayed fins? In which of the bony fish groups do we find these two types of fins?

The dipnoi (lungfish) can breathe using lung for a brief period of time. The lungfish are mainly freshwater forms in the areas they occur. Examples include *Lepidosiren* (American lungfish), *Protopterus* (African lungfish) and *Neoceratodus* (Australian lung fish). The coelacanths, one group of crossopterygians, are mainly marine deep sea forms. *Latimeria chalmulae* is the living fossil (i.e. the only living form) of coelacanth that occurs in Africa in Comoro Archipelago.




Fig 7.3 (a) The distribution of sarcopterygians (b) Nile tilapia (*O. niloticus*)

Actinopterygian bony fishes are ray finned fish in which a fin consists of a skin supported by horny rays. The paired fins are closely located as opposed to that of the sarcopterygians. They are the most highly successful and diverse of all the fishes and include over 95% of all living fish species predominating

both in fresh and marine waters. They represent an advanced adaptation of the bony fishes to strictly aquatic conditions.

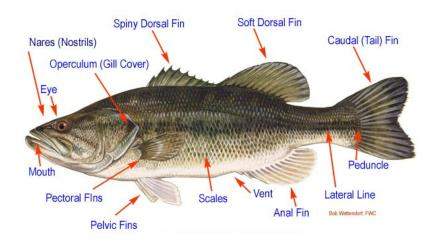


Fig. 7.4. External anatomy of a typical actinopterygian bony fish showing the various types of fins

Actinopterigian bony fishes are further subdivided into three groups: Chondrostei, Holostei (Neopterygii) and Teleostei. Chondrostei and Holostei have soft rayed fins that are supported by cartilaginous or soft rays; whereas teleostei have spiny rayed fins that are supported by bony (strong) spines. Examples of Chondrostei include Sturgeons, Bichirs, Paddlefishes and Spoonfishes. Holostei (Neopterygii) includes Bowfin, Garpikes, Gars, and Garfishes. Teleostei are the most advanced and the most numerous groups of actinopterygian fishes comprising about 23, 000 species out of the 24, 000 fish species. These are fish that are important as food and thus important in fishery. The following are the representative orders of teleosts:

- Anguilliformes (Anguillids) e.g. Eel (snake like appearance)
- Clupeiformes (Clupeids) e.g. Herring and Anchovies
- Salmoniformes (Salmonids) e.g. Salmon, Trout, Whitefishes, Pikes and Graylings
- Cypriniformes (Cyprinids/Ostariophysi)- Minnows, Carps, Catfishes

> Perciformes e.g. Perches, Wrasses, Dolphins, Hake, Mackerel, Tuna

### 6.2. The Ethiopian Fish and Fisheries

### 6.2.1. The Classification of Ethiopian Fish

Some of the fishes found in Ethiopian lakes and rivers are given by **Appendix-4.** The Ethiopian fish fauna are the bony fishes and freshwater forms, the majority of them belonging to teleosts. The Ethiopian fish fauna consists of 153 indigenous and 10 exotic species. It is important to bear in mind, however, that the diversity and abundance of Ethiopian fish fauna is not complete and further works are still underway.

#### Activity:

The What do we mean by the indigenous and exotic fish? Explain.

The Ethiopian indigenous freshwater fauna is a mixture of three different forms: Nilo-sudanic forms, East African high land forms and Endemic forms. The Nilo-Sudanic forms are those fishes related to West African fishes and include genera such as *Alestes, Bagrus, Citharinus, Hydrocynus, Hyperopisus, Labeo, Mormyrus* etc. The similarity is assumed due to past connections of the Nile to Central and West African river systems. These are the dominant forms in terms of diversity and are represented by a large number of species found in the Omo-Gibe, Baro-Akobo, Tekeze and Abay drainage basins but particularly predominate the Nile basin (Baro-Akobo, Tekeze and Abay). However, some elements of these forms also occur in the Southern Rift Valley Lakes (Lakes Abaya and Chamo), and the Shebelle-Ghenale basins. However, Nilotic fishes are almost entirely absent from the Awash and northern rift valley lakes

The East African highland forms are those related to fishes of eastern and southern Africa and include genera such as *Labeobarbus*, *Clarias*, *Garra*, *Oreochromis*, and *Varicorhinus*. These are found in the northern Rift Valley

lakes (e.g. Lakes Awassa, Ziwai, Langano), the highland lakes (e.g. Tana and Hayq), and associated river systems, and the Awash drainage basin.

The Endemic forms are very few comprising of about 38 species and 2 subspecies. Examples include a few genera such as *Danakilia, Nemacheilus,* and *Gara* (Lakes Abaya and Chamo), *Barbus* (Lakes Tana and Chamo), etc.

Exotic fish introduced to Ethiopian water bodies include fish such as carp in Koka and Fincha dams.

The economically important families of Ethiopian fish include the following:

# 1. Family Cichlidae (Cichlids)

This family is known to include three species of tilapias in Ethiopia. These are *Oreochromis niloticus*, *T.zilli and T. galilaea*. *O. niloticus* is found in most Ethiopian freshwaters and commonly known as Qoroso, St. Peter fish, Chogofe, etc. *O. niloticus* is the predominant fish in most of the Ethiopian fisheries.



Fig 7.5. Oreochromis niloticus (Nile tilapia)

# Family Centropomidae (Centropomids)

Most members are marine and only genus *Lates* is a freshwater form both in Ethiopia and Africa. *L. niloticus* (commonly called Nile perch) is the major species of the genus and found in Ethiopian Lakes such as Chamo, Abaya, Gambella lakes and Baro River. *L. niloticus* is carnivorous on other fish and thus it not good to introduce them into other water bodies than their natural habitats.



Fig 7.6. Lates niloticus (Nile perch)

# 3. Family Claridae (Clarids)

The common example is *Clarias gariepinus* (commonly Catfish, "Ambaza") found in L. Tana, L. Abaya and Awash River. *C. gariepinus* can be easily recognized by their elongated body and long hair like barbells around their mouth.



Fig. 7.7. Clarias gariepinus (Catfish, Ambaza)

# 4. Family Cyprinidae (Cyprinids)

It includes genera such as *Barbus* (commonly in Nech asa), *Labeo* and *Carp. Barbus* is more common in rivers than in lakes and is much common in L. Tana among the lakes. Three carp species (Common carp, grass carp and silver carp) are introduced species belonging to this family.




Fig. 7.8. (a) Barbus sp.

(b) *Cyprinus carpio* (Common carp)

Families such as **Salmonidae** (e.g. trout), **Poecillidae** and **Esocidae** include the introduced species.

# 6.2.2. The Ethiopian Fisheries

Most of the Ethiopian freshwater capture fisheries come from the rift valley lakes and Tana Lake (i.e. lake fisheries), and Baro and Akobo rivers (riverine fisheries). The two southern most lakes (Abaya and Chamo), Blue Nile and the Omo River have a much more diversified fauna (mainly Nilotic forms). However, Rift Valley lakes and the Awash River are poor in fish species being dominated by the Nile tilapia (*Oreochromis niloticus*), the African catfish (*Clarias gariepinus*) and a few cyprinids mostly *Barbus* sp.

# Activities:

- From the above paragraph;
- 1. Which Ethiopian lakes and/or rivers support most of the fisheries?
- 2. Which Ethiopian lakes and/or rivers support less fisheries?
- 3. Which fish species or genera are much common in most of the capture fisheries?

An estimation shows up that Ethiopia has a capture fishery potential of 30,000-50,000 tons of fish per anum for the lakes and 5,000 tons of fish per anum for the rivers. However, fish production is below 5, 000 tons per anum despite the crucial need for food supply in the country.

# Activity:

Why do you think that the Ethiopian capture fishery is underdeveloped? Write down your reasons on a piece of paper before you pass on to read the following section.

The following are some of the reasons for the under development of the Ethiopian capture fisheries.

- Lack of tradition in fish consumption or eating leading to less market demand
- Tack of trained man power only traditional fishing
- Lack of modern fishing gears and vessels (boats). Only Lake Tana has got some motorized fishing boats
- These attention given by the planners, policy makers, etc
- Tack of aid or government fund for the sector

# Activity:

In the past 1980s and 1990s, some aids were given to the development of Ethiopian capture fishery sector. Can you mention who the donors were?

In 1980s and 1990s the fishery sector has been supported by the European Union (EU) and the Ethiopian Orthodox Church/Inter Kerk Urk (EOC/DICA) projects. EU supported the Lake fisheries development project (LFDP) which was oriented to increase and improve fish production and marketing from the Rift Valley lakes. LFDP was implemented in two phases: LFDP phase I between 1981 and 1987 and LFDP phase II between 1992 and 1998.

The Ethiopian Orthodox Church/Inter Kerk Urk (EOC/DICA) implemented a development project in the southwest bay of Lake Tana from 1986. The project supported a purchase of motorized fishing boats to the lake for the first time in the region. The project also extended some small assistance to the

development of the most southern Lake Chamo through the supply of equipment and materials to the old established fishers' cooperative in Arba Minch.

#### Activity:

What do you think is the current status of the Ethiopian capture fishery? Improving? Explain.

In 2004 a National Fisheries Development Study Project was prepared, with the main objective of acquiring knowledge on the fisheries resource base, and identifying development and management interventions. The project is, however, pending subject to secure donor assistance. Thus after the termination of LFDP II in 1998 the fishery sector has been without actual project support, and hence its activities have been weakened, and even past project activities are not sustained.

#### Activity:

Do you think that there is any market outlet system for the Ethiopian fishermen? Explain.

The production increases are being marketed through private channels, with the FPME (Fish production and Marketing Enterprise, now an Enterprise) maintaining its level of business.

# Activity:

Dear student, let us now proceed to another form of fishery in Ethiopia: Aquaculture. How do you compare the status of development of aquaculture to capture fishery? Better/Less/Same? Why? Studies indicate that environmental conditions are conducive for aquaculture development in Ethiopia. There are also some aquaculture practices in reservoirs (dams) such as Koka, Fincha, etc. Aquaculture is also underdeveloped in the country.

# Activity:

Dear student, please discuss with your colleague or another student taking this course why aquaculture development is also underdeveloped in Ethiopia.

# Chapter Review Questions

Answer the following questions properly. Refer to the appropriate sections to confirm your answers

- 1. Define fisheries.
- 2. What is the difference between finfish and shell fish? Give examples.
- 3. List down the major groups of finfish
- 4. What are agnathan fish? Give examples
- 5. What are gnathostomatan fish? Give examples.
- 6. Which aquatic habitats do agnathan fish, cartilaginous fish and bony fish occupy?
- 7. What are the differences between sarcopterygian and actinopterygian bony fishes?
- 8. What are the differences between the dipnoi and crossopterygian bony fishes?
- 9. What are the differences among chondrostei, holostei and teleostei bony fishes?
- 10. List down the major bony fish families important in Ethiopian in fisheries. Give species or genus level examples.
- 11. Mention the previous development efforts made in Ethiopian fisheries?Who were donating fund?
- 12. What is the current status of Ethiopian fisheries development in Ethiopia? Explain.
- 13. What is aquaculture? What is the status of aquaculture development in Ethiopia?

# Chapter 7. Water Basin Management and Monitoring

# **Chapter Objectives:**

At the end of this chapter you will be able to:

- Define and describe an integrated water resources management program
- Texplain about the various Nile River Treaties and Agreements
- Comment on the Treaties and Agreements from the view points of better management approach for the river basin
- Tell the goals of Water Directive Framework
- Explain about Ramsar Convention on wetlands

# 7.1. Basic Water Management and Monitoring Programs

Dear student, let us now see about the various uses of water to human being and to the natural ecosystems before we can discuss about water management.

# Activity:

Dear student, can you please write down the various uses of water to us and the nature?

Human beings require water for many different uses including agriculture, irrigation, hydropower generation, drinking water supply, navigation, recreation and above all for healthy ecosystems. All these multiple-uses on water demand coordinated action and management to ensure sustainability of the water resource. Water is often considered as finite and economic commodity taking into account of affordability and equity criteria. Particularly fresh water is a finite and vulnerable resource, but essential to sustain life, development and the environment.

# Activity:

Dear student, taking into account of the multiple-use on the water, how do you think that the water resource can be properly managed to ensure sustainability?

Water management and development should be based on a participatory approach, involving users, planners, policy makers and all other stakeholders and users at all levels. Such management approach is known as **Integrated Water Resources Management (IWRM)**.

IWRM is a comprehensive, participatory planning and implementation tool which promotes the coordination for managing and developing water resources in a way that:

- Balances social and economic needs, and
- Ensures the protection and sustainability of ecosystems for future generations.

Specifically speaking, IWRM approaches involve applying knowledge from various disciplines as well as the insights from diverse stakeholders to devise and implement efficient, equitable and sustainable solutions to water and development problems. This approach is very important especially in the management of transboundary water resources.

# 7.2. The Nile Basin Initiative (NBI)

The Nile River is the longest river in the world and it has been providing life to the vast Nile basin for hundreds of thousands of years. Two of its major tributaries are the White Nile and the Blue Nile (Abay) Rivers. The major source of White Nile is **Lake Victoria** in east central Africa and the source of the Blue Nile is **Lake Tana** in Ethiopian high lands. The White Nile flows generally north through Uganda and into Sudan where it confluences with the Blue Nile (Abay) at Khartoum to form the **Nile River** proper. The Nile River continues to flow northwards into Egypt and ultimately into the Mediterranean Sea. The Nile River basin has an area of more than 3,349,000 km<sup>2</sup>. Refer to **Appendix-5** on a map of the Nile basin.

#### Activity:

From a map of Nile Basin in Appendix-5, is the Nile River a country bound river or a transboundary river? What do we mean by Transboundary River?

The Nile River is a transboundary river that generally involves ten African countries.

### Activity:

Dear student, above we have mentioned that Nile River is a transboundary river that involves ten African countries. Again by referring to Appendix-5, can you name those ten Nile basin countries?

**Nile basin countries** also known as the **riparian countries** are countries that lie in the catchment of the Nile River. These include Ethiopia, Sudan, Egypt, Kenya, Tanzania, Uganda, Rwanda, DR Congo, Burundi and Eritrea. Some of the countries have only a small part of their area within the basin, whilst others are virtually entirely within the Basin. Moreover, the countries contribute differently to the basin and have different needs for the water and other resources of the basin. The Nile basin within Ethiopia territory contributes about 58 % to the water of the Nile River.

# Activity:

The ar student, in Transboundary Rivers like the Nile River:

- 1. Which country do you think should own the river? Why? Explain.
- 2. How can the river water be properly and fairly utilized?
- 3. How can the river be properly managed for sustainability? Whose
  - responsibility should be the management of the river basin? Explain

Dear student, we will now go on to see the **Agreements** reached or made regarding the use and management of the Nile River at various points in time.

### Activity:

Dear student, before you go on to read the following sections on the Nile River Agreements, please discuss on the topic with your friend and try to write down the Agreements made so far.

The Nile River Agreements include:

- The Nile Water Agreement of 1929 and 1959
- The Nile Basin Initiative Agreement of May 14<sup>th</sup>, 2010

Most of the Nile basin countries have their own policy frameworks that address the use and management of their water resources including the Nile River. Let us now see some pints on:

- The Nile Water Agreement of 1929 and 1959
- The Nile Basin Initiative, and
- The Nile Basin Initiative Agreement of May 14<sup>th</sup>, 2010

# 1. The Nile Water Agreement of 1929 and 1959

This is a Nile treaty which Britain signed on behalf of its east African colonies with Sudan and Egypt. Some aspects of the treaty are:

Any projects that could threaten the volume of water reaching Egypt are forbidden.

- The agreement gives Egypt the right to inspect the entire length of the Nile.
- Egypt has a right to use about 75 % of the water while Sudan has 11 % and the rest of the countries share 14 %.
- The other riparian countries have to first seek permission from Egypt and Sudan before planning for any large scale development projects on the river that would affect the level and flow of the waters.
- Egypt has the right to control, reject and veto any projects from any other nations and has the right to undertake any desired projects and developments freely without consents of other riparian countries.

### Activity:

- Dear student, how would you feel about the fairness of this treaty in terms of equitable access to transboundary resources such as the Nile River? Do you think that the treaty needs reconsideration? Discuss with any other student taking the same course in your locality before you read the following sections.
- The upstream riparian countries criticize the treaty saying that it grants Egypt the lion's share of the Nile waters ignoring the rest upstream riparian countries which on the other hand are the major contributors to the Nile River. The treaty is often regarded as a colonial treaty that cannot be accepted in the era of Freedom.

#### Activity:

It is commonplace to see droughts caused by inadequate rainfall are becoming much prevalent in the countries like Ethiopia, Kenya, Tanzania and other upstream countries causing malnutrition. What alternative do you think that these countries have to change the situation?

#### **2.** The Nile Basin Initiative (NBI)

The struggle for fair and equitable utilization of the Nile River continued to be a stance of most of the riparian countries. Accordingly, the Nile Basin Initiative was established by the riparian countries in 1999.

#### Activity:

Dear student, what do you think is an NBI? Is it an agreement reached among the riparian states or a legal body established by the riparian states?

NBI is a transitional arrangement established by the Nile Basin States at the meeting of their Council of Ministers held in Dar-es-Salaam, Tanzania, on 22<sup>nd</sup> February, 1999.

### Activity:

Dear student, now you have learnt that NBI is not an agreement. It is rather a legal body established by the riparian countries. What do you think is the role of NBI?

#### NBI:

- Is responsible to foster cooperation and sustainable development of the Nile River for the benefit of the inhabitants of the riparian countries.
- Seeks to develop the river in a cooperative manner, share substantial socioeconomic benefits, and promote regional peace and security.

The NBI secretariat is based in Entebbe, Uganda and led by the Council of Ministers of Water Affairs of the Nile Basin states (Nile Council of Ministers, or NILE-COM).

### 3. The New Nile Basin Framework of 2010

For over a decade, the nine riparian countries and Eritrea as an observer have been negotiating to draft a new treaty on the usage of the Nile waters. All the countries agreed on the framework agreement apart from a clause which will reduce Egypt and Sudan's right to use more than 85 percent of the water. However, Egypt and Sudan want to maintain the old status quo of them using the biggest percentage of the water as stipulated in two colonial agreements they signed with the British in 1929 and 1959.

Ultimately the **Nile Basin Initiative Agreement** was signed among four Nile basin countries (Ethiopia, Rwanda, Tanzania, and Uganda) who signed the Agreement on the "<u>Nile River Basin Cooperative Framework</u>" in Uganda on 14<sup>th</sup> May, 2010. Burundi, Democratic Republic of Congo (DR Congo) and Kenya are expected to join the agreement sooner. The Cooperative Framework stipulates fair and equitable utilization of the Nile River basin and will remain open for one year to allow Egypt and Sudan join the rest of the countries.

### Activity:

Dear student, what do you think are the arguments of the seven riparian countries against the old treaty on the Nile Basin and their reasons to sign a new agreement, the Nile Basin Initiative Agreement on the "Nile River Basin Cooperative Framework" in May, 2010? Write your answers down before you pass on to reading the following parts.

Some of the reasons for reaching the Nile Basin Initiative Agreement on the "Nile River Basin Cooperative Framework" in May, 2010 include:

The old colonial treaty signed among Britain, Egypt and Sudan was not fair and does not entail equitable utilization of the Nile River Basin.

- The riparian countries are now independent states and thus have equal rights as Egypt to use the Nile waters.
- The upstream countries are in dire need of using the water to generate hydropower and irrigation following persistent drought which has hit many of the countries leaving millions of their citizens on the verge of starvation.

According to the framework agreement the **Nile Basin Initiative** will be transformed into the **Nile Basin Commission** which will coordinate the equitable usage of the water.

#### Activity:

Dear student, among the Agreements on the Nile River we have seen above, which one can ensure equitability, and the protection and sustainability of ecosystems for future generations in your opinion. Why?

### 7.3. The Water Framework Directive

The **Water Framework Directive** is a European Union water legislation which commits European Union member states to achieve good **qualitative** and **quantitative** status of all water bodies by 2015. The Directive was made on 23 October 2000 and came into force 22 December 2000. Currently is an active legislation.

Dear Student, the following are some of the important points you need to note about the Directive:

The Directive establishes a framework for the European Community action in the field of water policy

- It is a framework in the sense that it prescribes steps to reach the common goal rather than adopting the more traditional limit value approach.
- The directive defines 'surface water status' as the general expression of the status of a body of surface water, determined by the poorer of its ecological status and its chemical status.
- Thus, to achieve 'good surface water status' both the ecological status and the chemical status of a surface water body need to be at least 'good'. Ecological status refers to the quality of the structure and functioning of aquatic ecosystems of the surface waters.
- Water is an important facet of all life and the water framework directive sets standards which ensure the safe access of this resource. The Directive aims "River Basin Management"

# 7.4. Convention on Wetlands Management

### Activity:

Dear student, in section 1.5 (in chapter 1) of this module, can you please recall some of the various ecological functions and socio-economic vales of wetlands? Please write them down.

Recall that wetlands are among the most productive ecosystems. Given the vulnerability of wetlands, their importance for water supply and the growing pressures to convert them to agriculture uses, there is an urgent need to try to achieve sustainable use of wetlands.

Dear student, sustainable management of wetlands involves consideration of three important factors: Environmental, Socio-economic and Policy factors. This is shown in Fig 7.1 below. A Module for Aquatic Sciences and Wetland Management (Biol 302)

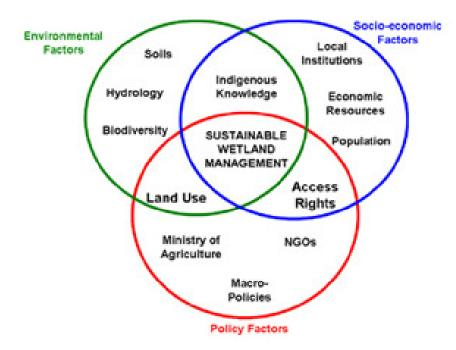


Fig. 7.1 Factors involved in the sustainable management of wetlands.

# Activity:

Dear student, can you give examples how these factors are involved in the sustainable management of wetlands?

For instance, sustainable management of wetlands requires maintaining some of the natural characteristics of wetlands while also allowing partial conversion to allow activities which can meet the economic needs of communities. A balance has to be struck between the environmental functioning of wetlands and their use for livelihood purposes. Usually sustainable management of wetlands involves minimal conversion of the wetland and limited degradation of the catchment.

In the following sections we will see about the wetlands management in Ethiopia and at international level.

# 1. Wetlands Management in Ethiopia

Generally in Ethiopia, wetland management has been given little attention until a non governmental organization namely Ethio Wetlands and Natural Resources Association (EWNRA) initiated research in southwest Ethiopia, Illubabor zone, Oromia regional state, for the sustainable management of wetlands.

# 2. Wetlands Management at International Level

**Ramsar Convention** on Wetlands Management is an international intergovernmental treaty adopted on 2 February 1971 in the Iranian city of Ramsar to address global concerns regarding wetland loss and degradation. It is the first of the modern global intergovernmental treaties on the conservation and sustainable use of natural resources. The Convention entered into force in 1975 and as of December 2006 has 153 Contracting Parties, or member States, in all parts of the world. Ethiopia is not among the Ramsar Convention Member State.

The Convention was primarily on wetlands of international importance, especially as Waterfowl (water birds) habitat. Over the years, however, the Convention has broadened its scope of implementation to cover **all aspects** of wetland conservation and wise use, recognizing wetlands as ecosystems that are extremely important for biodiversity conservation and for the well-being of human communities.

The primary purposes of the treaty are to list wetlands of international importance and to promote their wise use, with the ultimate goal of preserving the world's wetlands. Methods include restricting access to the majority portion of wetland areas, as well as educating the public to combat the misconception that wetlands are wastelands.

# Chapter Review Questions

Answer the following questions properly. Refer to the appropriate sections to confirm your answers

- 1. What is integrated water resource management?
- 2. Who are stakeholders in integrated water resource management?
- 3. What are the origins of Nile River? Where does it end?
- 4. List down the Nile Basin riparian countries.
- 5. List down the Treaties or Agreements made on the Nile Basin (past and present).
- 6. Which Agreement is said to be damaging to the upstream riparian countries?
- 7. Which agreement is said to be rational in equitable utilization of the Nile Basin?
- 8. Which Agreement is more sound in terms of integrated water resource management to ensure equitable and sustainable management of the Nile Basin?
- 9. What is the Nile Basin Initiative? The Nile Basin Commission?
- 10. What is the Water directive Framework?
- 11. What are the three factors that need to be considered in sustainable management of wetlands?
- 12. What is the Ethio Wetlands and Natural Resources Association (EWNRA)?
- 13. What is Ramsar Convention? Is Ethiopia a member of Ramsar Convention?

#### References

- Abebe Getahun (2003). The Nile: Riverine fish and fisheries. Presented at the Food and water challenge international workshop that took place in Addis Ababa, Ethiopia on Dec. 10-11, 2003.
- Afework Hailu, Wood, A., Abott, P. and Dixon, A. (2000). Sustainable Wetland Management in Illubabor Zone, South-west Ethiopia: Understanding wetlands and their management.
- Bartram, J. and Ballance, R. (1996). Water Quality Monitoring. A Practical guide to the design and implementation of water quality studies and monitoring program., TJ Press (Padstow) Ltd, Britain.
- **Bouchard, R.W**., Jr. (2004). Guide to aquatic macro invertebrates of the UpperMidwest. Water Resources Center, University of Minnesota, St. Paul, MN.
- **Bronmark**, C. and Hansson, L. A. (1998). *The Biology of lakes and Ponds*. Oxford University Press.
- Clesceri, L. S., Greenberg, A. E., Eaton, A. D. (1998). Standard Methods for the Examination of Water and Wastewater. 20<sup>th</sup> ed. American Public Health Association, USA.
- Cowardin, L.M., Carter, V., Golet, F.C. and LaRoe, E.T. (1979).Classification of wetlands and deepwater habitats of the United States.U.S. Department of the Interior, Fish and Wildlife service,Washington, D.C.
- Dixon, A. and Wood, A. (2001). Sustainable wetland management for food security and rural livelihoods in south west Ethiopia: the interactions of local knowledge and institutions, government policies and globalization. A paper presented from 5-8 June 2001, National University of Rwanda.
- **Ekholm, P.**, Kallio, K., Salo, S., Pietiläinen, O.P., Rekolainen, S., Laine, Y. and Joukola, M. (2000). Relationship between catchment characteristics and nutrient concentrations in an agricultural river

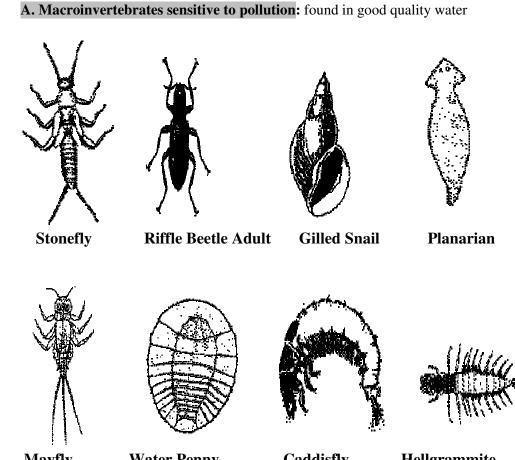
system. Water Research, 34 (15): 3709-3716.

- Environmental Protection Agency (2001). The wetland fact sheets: Types of Wetlands, USA
- James, D. P. and Chanson, H. (1999). A study of extreme reservoir siltation in Australia. A report on Water 99 Joint Congress - Brisbane, Australia 6-8 July 1999.
- Kusler, J. (2006). Common Questions: Wetland Classification. Association of State Wetland Managers, Inc, New York.
- Mesfin Bayou and Getachew Tesfaye (2003). Wetlands: Policy issues in Ethiopia. Proceedings of Organized by Biological Society of Ethiopia, Addis Ababa
- Mitsch, J. and Gosselink, g. (1993). Wetlands. Thompson publishing company, New York.
- Ramsar Convention Manual (2006). A Guide to the Convention on Wetlands (Ramsar, Iran, 1971), 4th edition. Ramsar Convention Secretariat, Gland, Switzerland.
- Vollenweider, R. A. (eds) (1974). A Manual on methods for Measuring Primary Production in Aquatic Environments. 2<sup>nd</sup> ed. Blackwell Scientific Publications, Oxford.
- World Health Organization (2008).Guidelines for Drinking Water Quality: incorporating 1st and 2nd addenda, Vol.1, Recommendations. 3rd ed., Geneva
- World Population Prospects (2009): The 2008 Revision. Population Division of the Department of Economics and Social Affairs of the United Nations Secretariat; June 2009. Available at:

http://www.un.org/esa/population/publications/popnews/Newsltr\_87.pdf.

Zerihun Woldu and Kumilachew Yeshitla (1998). The wetland vegetation of Illubabor Zone. Annual progress report for the year 1997-98.Department of Biology, Addis Ababa University, Addis Ababa.

Appendix-1. List of some of the benthic macroinvertebrates according to their sensitivity and tolerance to water pollution




Mayfly

Water Penny

Caddisfly

Hellgrammite

B. Macroinvertebrates partly sensitive to pollution: found in good or fair quality water



# C. Macroinvertebrates tolerant of pollution: found in any quality water







Aquatic Worm

Black Fly

Lunged Snail



Leech

Midge Fly



Mulugeta Wakjira, Department of Biology, Jimma University, August, 2010 107 **Appendix 2**: Some of the biological indexes and scores of macroinvertebrates in water quality assessment

### 1. EPT Index

This is a measure of the presence and abundance of members of the insect orders Ephemeroptera (mayfly), Plecoptera (stonefly) and Trichoptera (caddisfly). EPT indexes, however, naturally vary from region to region, but generally, within a region, the greater the number of taxa from these orders, the better the water quality.

# 2. Chandler Biotic Index

This index recognizes five levels of abundance and weighting the score of each indicator accordingly. For example each abundant sensitive species attracts a very **high score** while each abundant tolerant species obtains a very **low score**.

Species or Group	cies or Group Increasing Abundance				
	Р	F	C	А	V
F Each species of: Planaria alpina (Perlidae,	90	94	98	99	100
Perlodidae, Tenopterygidae, Isoperlidae,					
Chlorperlidae)					
Teach species of Nemouridae, Lectridae,	84	89	94	97	98
Capniidae, Amphinemura)					
Each species of Ephemmeroptera		84	90	94	97
Each species of cased caddis, megalopetion	75	80	86	91	94
Each species of Ancylus		75	82	87	91
Each species of Rhyacophila (Trichoptera)	65	70	77	83	88
Genera of Dicraneta, Limnophora		65	72	78	84
Genera of Simulium	56	61	67	73	75
F Genera of Coleoptera, Nematoda	51	55	61	66	72

### Table A. Chandler scoring systems

The Genera of Amphinemura (Plecoptera)	47	50	54	58	63
Genera of Baetis (Ephemmeroptera)	44	46	48	50	52
൙ Genera of Gammarus					
	40	40	40	40	40
Each species of uncases caddis	38	36	35	33	31
Each species of Tricldida	35	33	31	29	25
൙ Genera of Hydracarina	32	30	28	25	21
F Each species of Mollusca	30	28	25	22	18
Each species of Chironomids	28	25	21	18	15
Each species of Glossiphonia	26	23	20	16	13
The Each species of Aselu	25	22	18	14	10

#### A Module for Aquatic Sciences and Wetland Management (Biol 302)

(Source: Water and Wastewater Analysis, Gray, 1999)

Levels of Abundance in Chandler Scoring systems

Level	Number per 5 minutes samples
☞ P= present	
☞ F= Few	
☞ C=Common	
☞ A= Abundant	50-100
☞ V= Very abundant	>100

## 3. The Biological Monitoring Working Party (BMWP) Score

This score system relies on identification to the family level and is not specific to any single river catchment or geographic area. It thus reduces effort and taxonomic expertise necessary for identification of indicator organisms. It has been standardized by the international organization for standardization (ISO) and can be used to reflect the impact of organic pollution. A Module for Aquatic Sciences and Wetland Management (Biol 302)

Examples of the family.	score
Siphnuridae, Heptagenidae, Ephemeredllidae, Ephemeridae	10
Periidae, Chloroperlidae, Aphelocheiridae.	
Phryganeidae, Mollanidae, Baracidae, heptoceridae, Goeridae,	9
Sericostomatidae.	
Lestidae, Agriidae, Gomphidae, Aeshnidae	8
Nemouridae, Rrhyacophilidae, Polyentropodidae, Limnephilidae,	
Caenidae	
Neritidae, Viviparidae, Ancylidae, Unionidae	
Elminthidae, Clorysomelidae, Hydrosychisae,	
Bactidae, Sialidae, Pisciolodae.	
Valvatidae, Hymnaeidae, Planorbidae, Sphaeriidae	
Chironomidae	
Oligochaeta (whole class)	1

(Source: Water and Wastewater Analysis, Gray, 1999)

Lake category	Chlorophyll (mg/m <sup>3</sup> )		
		Average	Max
Ultra-Oligotrophic	<1	<2.5	
Oligotrophic	<2.5	<8.0	
Mesotrophic		2.5-8	8-25
Eutrophic		8-25	25-75
Hypertrophic	>25	>75	

**Appendix-3**: Trophic classification scheme for lake waters proposed by the OECD based on the chlorophyll a concentration (Source:McGarrigle *et al.*, 2002).

Water body	Some fish examples
Abaya Lake	Barbus, Clarias, Labeo, Hydrocynus, Gara
Awassa Lake	Barbus, Tilapia, Clarius
Chamo Lake	Lates niloticus, Barbus, Labeo, Clarias, Gara, Oreochromis
Tana Lake	Barbus, Clarius, O. niloticus
Ziway Lake	Cichilidae (e.g. Lates niloticus) and Cyprinidae
Hayq Lake	Oreochromis niloticus (O. niloticus), Clarias
Awash River	O. niloticus, Clarius, Barbus
Abay River	Barbus, Lates niloticus (L. niloticus)
Omo/Gibe River	Barbus, Labeo, Microlepidotus, Barilius, Protopterus
Wabishebele River	Barbus, Synodontis, Mormyrus
Baro River	L. niloticus, O. niloticus, Hydrocyon

**Appendix-4:** Some Representative Fishes in the Major Lakes and Rivers of Ethiopia





### Appendix 6: Assignment

- **I. Instruction:** Dear student, strictly pay attention to the following points:
  - The questions in this assignment are set out of the whole chapters of the course to check the extent of your acquirement from the course.
  - You are, thus, required to be self dependent while working out all the questions. You need to refer to the proper sections in the course module to properly understand and give appropriate answer.
  - Any attempt to copy from others is a cheating act and that will lead to the cancellation of your results up on investigation by the instructor in charge of the course.

## **II. Questions**

- 1. Discuss the three major categories of aquatic ecosystems namely freshwater, estuarine and marine.
- What are wetland ecosystems? Discuss the socio-economic and ecological values of wetlands and give examples of some of their socioeconomic benefits in Ethiopia.
- 3. Distinguish between the lentic and lotic ecosystems? Give examples for each type of ecosystem. Define thermal stratification and explain how and in which types of water bodies (lentic or lotic) it tends to develop.
- 4. What is eutrophication? How do anthropogenic activities exacerbate the condition of eutrophication?
- 5. Define a catchment or drainage basin and list down and discuss the seven Ethiopian drainage basins according to their respective topographic regions. Give examples of rivers and lakes located in each basin (include their fishery importance, endorheic and exorheic features).
- Distinguish among the following terms that apply to zonations in lakes and zonations in marine ecosystems and define each accordingly. (Littoral, Limnetic, Profundal, Euphotic, Aphotic, Intertidal, Oceanic, Pelagic, Abyssal plain, Benthic)
- 7. Distinguish among plankton, neckton and benthos in aquatic ecosystems and account for the differences between holoplankton, meroplankton

zooplankton, phagoplankton, phytoplankton and bacterioplankton. Give examples

- 8. Define water pollution and distinguish between point source and diffuse source pollution. Give examples.
- 9. Discuss some examples on the effects of the various pollutions and explain how forests affect water quality and quantity.
- 10. Define water quality and factors that affect water quality.
- 11. List down and discuss any three physico-chemical and two biological parameters used to measure water quality.
- 12. Distinguish between finfish and shell fish? Give examples. Which of these are known in Ethiopian water bodies?
- 13. Distinguish between the agnathan and gnathostomatan fish. Give examples.
- 14. What are the differences among chondrostei, holostei and teleostei bony fishes? Which of these fish groups predominate in Ethiopian water bodies? List down the major bony fish families important in Ethiopian in fisheries. Give species or genus level examples.
- 15. How does aquaculture differ from capture fisheries?
- 16. Mention the previous development efforts made in Ethiopian fisheries and its current status.
- 17. List down the past and present Treaties or Agreements made on the Nile River. Which of these Agreements is said to be damaging to the upstream riparian countries? Which agreement is said to be rational in equitable utilization of the Nile Basin? Which Agreement is more sound in terms of integrated water resource management to ensure equitable and sustainable management of the Nile Basin? Discuss explicitly.
- 18. Distinguish between the Nile Basin Initiative and the Nile Basin Commission?
- 19. What are the three factors that need to be considered in sustainable management of wetlands?
- 20. What is the Ethio Wetlands and Natural Resources Association (EWNRA)?
- **21.** What is Ramsar Convention? Is Ethiopia a member of Ramsar Convention?